

Welcome Deer Run Community Meeting

February 9, 2021

Meeting Agenda

1. Welcome & Introductions

- 2. Meeting Purpose and Schedule
- 3. The Country Club at Deer Run Property And Seminole County
- 4. Your Potential Role In This Process
- 5. Questions, Input & Comments





Golf Course Acquisition – Benefit Evaluation Procedure

Purpose and Scope

Acquisition and conversion of Golf Course properties can be beneficial to the citizens by providing public open park space and storm water and groundwater benefits and/or remediation. This document establishes a process and the associated estimated costs for the evaluation and potential acquisition and initial development of Golf Course properties.

Evaluation

The following table contains estimates of costs associated with tasks that will be used to evaluate Golf Course properties pre-acquisition.

Task	Time	Cost Estimate				
Obtain Purchase Prices from Owner	2-3 weeks	\$0				
Place Development Plans in Abeyance	1-2 months	\$0				
Community Interest Meeting for Purchase Consideration	2-4 months	\$1,000 (staff time and materials)				
MSBU Process for Community Financial Engagement Property Appraisals	4-6 months 2 months	\$1,000 (staff time and materials) \$5,000-\$10,000 (depending on size and complexity of property)				
Existing Structures Assessment (Buildings) Phase I Environmental Study	2 months 2-3 months	\$20,000-\$40,000 (depending on size and complexity of property) \$10,000-\$15,000 (depending on size and complexity of property)				
Boundary Survey	1-2 months	\$20,000-\$30,000 (depending or size and complexity of property				
Ground Water Modeling	1-2months	\$10,000-\$20,000				
St, Johns River Water Management District – Water Matters Process	4-6 months	\$1,000 (staff time and materials)				
CUP Economic Analysis	1 month	\$1,000 (staff time and materials)				
Table-top TMDL Benefit Analysis	2 months	\$1,000 (staff time and materials)				
Wetlands Analysis	3-4 months	\$20,000-\$25,000 (restoration/mitigation assessment)				
Estimated Initial Investment	6+ months	\$90,000-\$140,000				

Post Evaluation

Once the assessment of the Golf Course property is complete and the outcome is favorable, the following table provides the next steps.


Task	Time	Cost Estimate		
Purchase Process (runs concurrent with the items in the Evaluation section)	9-12 months	variable		
BCC Consideration and Approval	END			

Initial Development

The following table provides estimates for the initial development of the site, post-acquisition, as both a park and storm water treatment area.

Task	Time	Cost Estimate
Construction of Storm Water Treatment System(s)	1-2 years	\$1M (Design \$120K, CEI \$100K, Construction \$800K)
Phase II Environmental Assessment (if needed)	Additional 3 months to Phase I	\$15,000-\$25,000 (depending on size and complexity of property and results of Phase I)
Potential Development Program Assessment	3-4 months during/after community outreach	\$1,000 (staff time and materials)
Estimated Initial Development Costs	1-2 years	\$1,026,000

Golf Course Acquisition – Benefit Evaluation Procedure



Golf Course Acquisition – Benefit Evaluation Procedure

Sc Pr	hedule of Upcoming oject Milestones	20	21 JAN			FEB	1	MAR	AF	R	MA	,	JU	Ν.,	JUL
		1 2	3 4	4 5	6 7	8 9	101	1 12 13	14 15 16	17 18 1	9 20 21 2	22 23	24 25 26	27 28	29 30 31 32
DL	JE DILIGENCE TIMELINE														
A1	Place Development Plans in Abeyance	¢.	an 1												
A2	Community Interest Meeting for Purchase Consideration		_			Feb 9									
A3	Survey/Comment Period				5										
A4	Present Findings / Recommendation (BCC Meeting)					50	Feb	23							
	IF Supported By Community and BCC:					F					-				
B1	MSBU Process for Community Financial Engagement					•	Du	ration: 4 l	Nonths*				ł,		
B2	Property Appraisal					÷	Du	ation: 2 I	lonths*	+			ł		
B 3	Existing Structures Inventory and Preliminary Assessment					÷	Du	ation: 2 I	lonths*				Ч		
B 4	Phase I Environmental Study					4	Du	ation: 2	Nonths*	-			H		
B5	Phase II Environmental Study (if required)					þ	Du	ration: 3 l	Months*						
B 6	Boundary Survey					7	Du	ation: 1-2	Months*	-			-i		
B7	Ground Water Modeling					÷	Du	ation: 1-2	2 Months*	-			H		
B 8	SJRWMD Water Matters Process					4	Du	ration: 3	Vonths*		-		H'		
B9	CUP Economic Analysis					4	11	lonth*					-		
B10	Table-top TMDL Benefit Analysis					7	Du	ation: 2 I	Nonths*				-		
B11	Wetlands Analysis					4	Du	ration: 3 l	Nonths*			_			
B12	Presentation and BCC Direction				1						1		1	A	ın 22

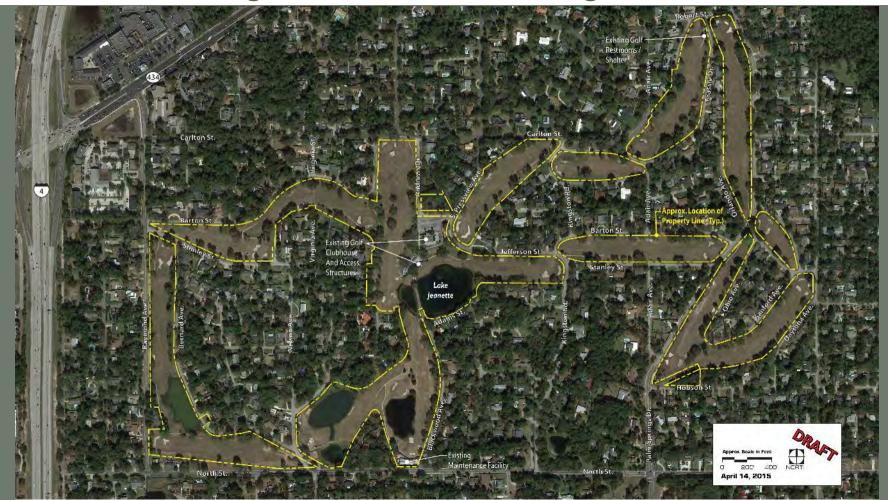


2. Country Club Property and the County

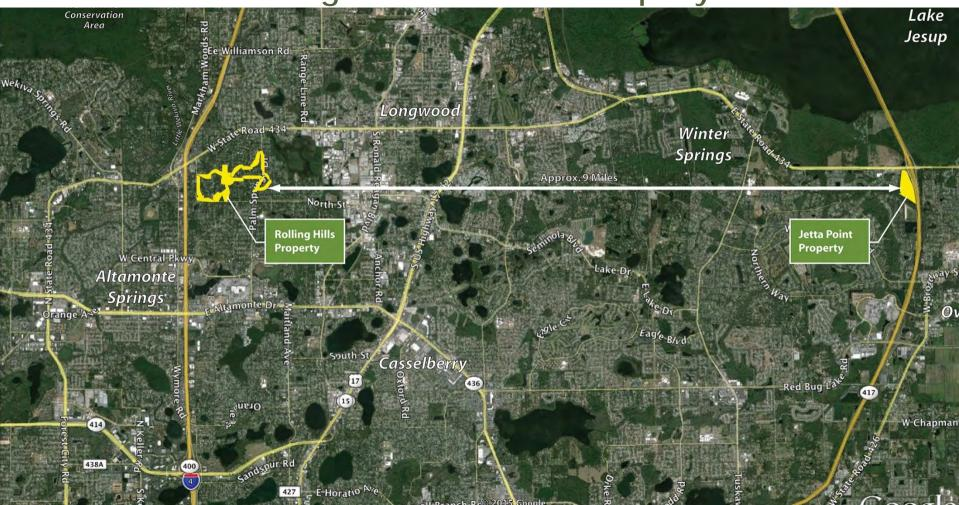
14 Golf Courses in Seminole County

1.4.4.	Alaqua Country Club	Private	Heathrow	Private Ownership
	Heathrow Country Club and Legacy Club	Private	Heathrow	Private Ownership
	The Legacy Club at Alaqua Lakes	Private	Longwood	Private Ownership
	Timacuan Golf Club	Public	Lake Mary	Private Ownership
	Tuscawilla Country Club	Private	Winter Springs	Private Ownership
	Wekiva Golf Club	Public	Longwood	Private Ownership
	Casselberry Golf Club	Public	Casselberry	City of Casselberry
11	Mayfair Country Club	Public	Sanford	City of Sanford
	Twin Rivers Golf Club	Public	Oviedo	City of Oviedo
	Sabal Point Country Club	Private	Longwood	CLOSED 2005
	Winter Springs Golf Club	Public	Winter Springs	CLOSED 2007
	Rolling Hills Country Club	Public	Longwood	CLOSED 2014
	Magnolia Plantation Golf Club	Public	Lake Mary	CLOSED 2017
	Country Club at Deer Run	Public	Casselberry	CLOSED 2019

Rolling Hills Golf Course – Longwood, FL



Rolling Hills & Jetta Point Property



Rolling Hills Community Park- Phase I Development




Rolling Hills Community Park- Phase I Development

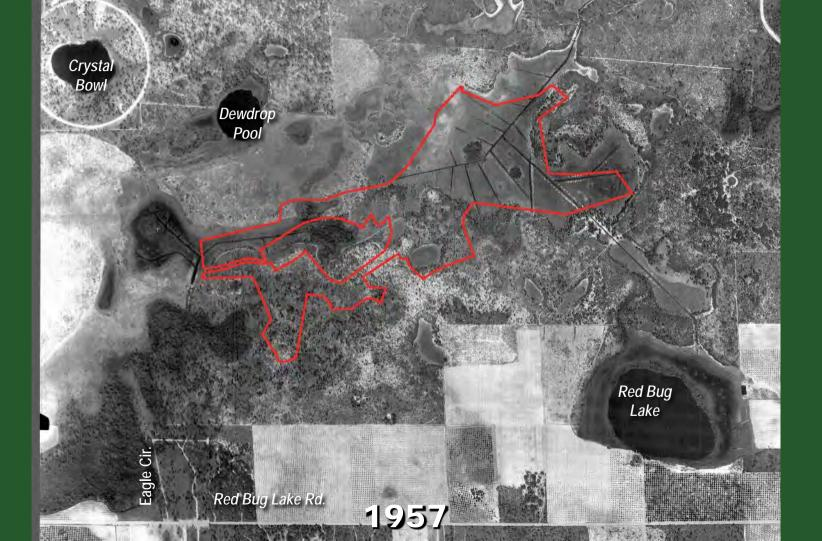


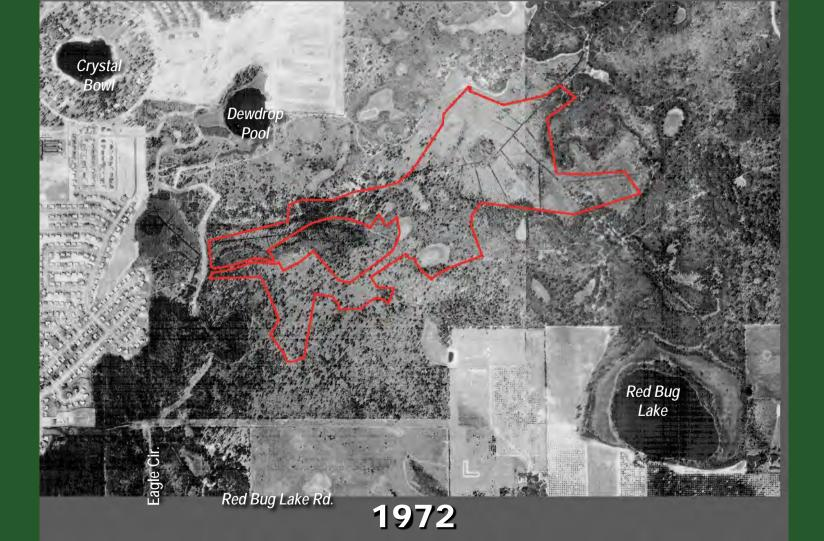
Rolling Hills Community Park – Potential Future Vision



















Analysis of Existing Property Information



Proposed Development Information:

- 1. Existing Utility Easements Map
- 2. FEMA Flood Zones Map
- 3. Traffic Assessment
- 4. Environmental Analysis
- 5. Survey Information

Additional Information:

- 1. County Mapping (Stormwater, Utilities, Parcel Mapping, GIS Information, etc.)
- 2. Historical Aerials / Research
- 3. On-Site Review

Potential Park Property Inventory & Analysis

1. Legal

- a) Boundary Survey
- b) Easements (Utility, Drainage, etc)
- c) MSBU Boundary

2. Context

- a) Land Use
- b) Zoning
- c) Topography (USGS)
- d) Soils
- e) Flood Maps
- f) Protection Areas (Wekiva, Bear)
- g) Drainage

3. Circulation

- a) Vehicular (Collectors, Residential Streets, etc.)
- b) Pedestrian (Sidewalks, Crossings)
- c) Conflict Points

4. Sensory

a) Views (Positive, Negative)

5. Natural Physical Features

- a) Tree Inventory (ongoing)
- b) Water Bodies
- c) Topography (USGS/spot el.)

6. Man-Made Features

- a) Greens, Tees, Bunkers Located
- b) Buildings & Structures
- c) Adjacencies
- d) Encroachments

7. Utilities

- a) Stormwater Structures, Flows
- b) Overhead Utilities
- c) Electrical Infrastructure







Existing Structures

Existing Structures

'High and Dry' Areas

INFILL OF LOUGH

Drainage and Adjacent Uses

A REALED MADE SALE (MARK SEE ANTHER

'In Between' Spaces



Edge Places

Natural Environment

Dewdrop Pool

5

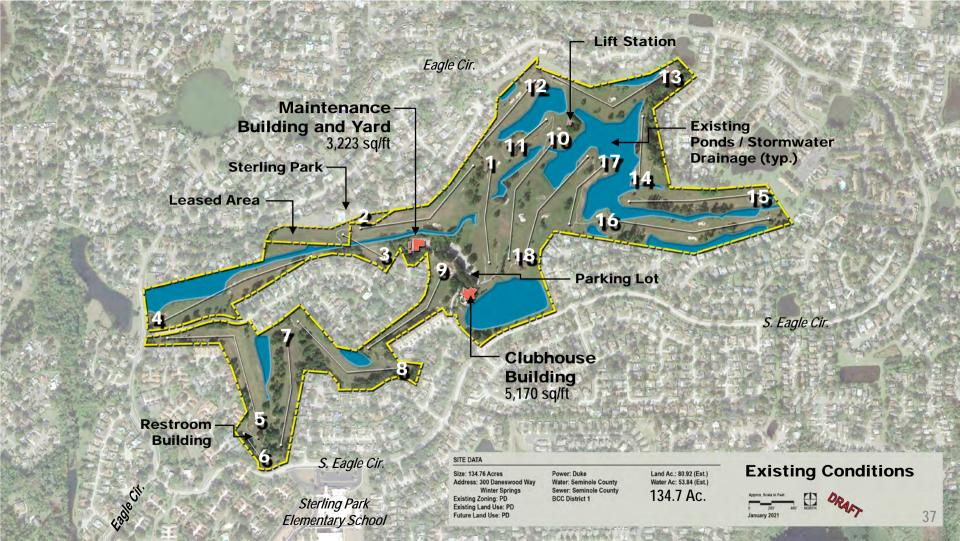
agle (

The Country Club At Deer Run

S. Eagle Cir.

S. Eagle Cir. Sterting Park Elementary School

Red Bug Lake





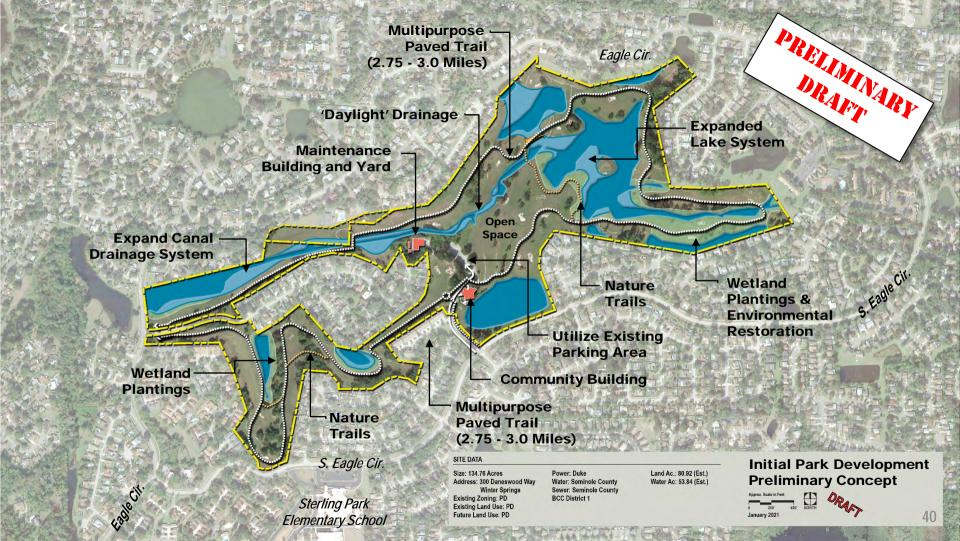
Possible Park Development Scenarios

Initial Park Development Program:

- 1. Property Stabilization
- 2. Multipurpose Trail (Approx. 2.75 - 3.0 Miles)
- 3. Pedestrian Bridges
- 4. Community Building
- 5. Picnic Areas
- 6. Nature Trails
- 7. Multipurpose Open Space

Stormwater Improvements:

- 1. Stormwater Treatment Syst.
- 2. Expanded Lakes/Waterways
- 3. Environmental Restoration
- 4. Misc. Improvements



Possible Park Development Scenarios

Initial Park Development Program:

- 1. Property Stabilization
- 2. Multipurpose Trail (Approx. 2.75 - 3.0 Miles)
- 3. Pedestrian Bridges
- 4. Community Building
- 5. Picnic Areas
- 6. Nature Trails
- 7. Multipurpose Open Space

Stormwater Improvements:

- 1. Stormwater Treatment Syst.
- 2. Expanded Lakes/Waterways
- 3. Environmental Restoration
- 4. Misc. Improvements

Additional Passive Park Development Program:

- 1. Playground Area
- 2. Restroom Building
- 3. Exercise Stations
- 4. Additional Picnic Areas
- 5. Additional Parking Area
- 6. Additional Trail
 - Connections/Gateways
- 7. Boardwalks, Fishing Pier
- 8. Reforested Areas
- 9. Potential Sterling Park Imp.

Active Recreation Development Program:

- 1. Driving Range/ Putting Green
- 2. Gardens (Community, Butterfly, Memorial, etc.)
- 3. Pickleball Courts
- 4. Disc Golf
- 5. Active Multipurpose Fields
- 6. Expanded Parking
- 7. Outdoor Courtyard Areas at Community Building

Driven By Partnerships, Sponsorships & Community Involvement



Other Development Considerations



- 1. Existing Structures (Demolition vs. Rehab)
- 2. Infrastructure Evaluation
- 3. Environmental Issues/Permits
- 4. Soft Costs
- 5. Construction Costs

Potential Projected Costs

Due Diligence Completion (estimated)

Appraisals, MSBU Process, Survey, Structures Assessment SJRWMD Water Matters Process, Wetlands Modeling, CUP Analysis, TMDL Benefits Analysis

Property Acquisition Environmental Remediation (if needed) \$7,000,000* TBD / Unknown

Property Maintenance – Year One (grounds only)

\$225,000

\$90,000

SUBTOTAL (Estimated)

\$7,315,000

= ACTUAL ANTICIPATED PROPERTY PURCHASE PRICE INCLUDES PURCHASE OF WEKIVA GOLF CLUB FOR A TOTAL OF \$14M

Possible Park Development Scenarios – Projected Costs

Initial Park Development Program:

1. Property Stabilization 2. Multipurpose Trail (Approx. 2.75 - 3.0 Miles) Security 3.0 Miles) Security 3.0 Miles)

5. Picnic Areas

6. Nature Trails

7. Multipurpose Open Space

Stormwater Improvements:



Additional Passive Park Development Program:

- 1. Playground Area
- 2. Restroom Building
- 3. Exercise Stations



Connections/Gateways

- 7. Boardwalks, Fishing Pier
- 8. Reforested Area
- 9. Potential Sterling Park Imp.

Active Recreation Development Program:

1. Driving Range/ Putting Green

2. Gardens (Community,



5. Active Multipurpose Fields

- 6. Expanded Parking
- 7. Outdoor Courtyard Areas at Community Building

Driven By Partnerships, Sponsorships & Community Involvement

Projected Cost Comparison – Preliminary*

PROJECT MILESTONE	Rolling Hills	Deer Run
Due Diligence Cost	\$269,846	\$90,000*
Property Acquisition	\$4,050,000	\$7,000,000*
Environmental Remediation (MSBU)	\$1,500,000	Unknown*
Property Maintenance – Year One	\$191,505	\$225,000*
Initial Park Development	\$4,000,000	\$6,100,000*
TOTALS - PROJECTED	\$9,741,505	\$13,415,000*

* = PRELIMINIARY ESTIMATE ONLY – THESE FIGURES USED FOR ILLUSTRATIVE PURPOSES

Projected Cost Comparison – Preliminary*

PROJECT MILESTONE	Rolling Hills	Deer Run
Due Diligence Cost	\$269,846	\$90,000*
Property Acquisition	\$4,050,000	\$7,000,000*
Environmental Remediation (MSBU)	\$1,500,000	Unknown*
Property Maintenance – Year One	\$191,505	\$225,000*
Initial Park Development	\$4,000,000	\$6,100,000*
TOTALS - PROJECTED	\$9,741,505	\$13,415,000*

* = PRELIMINIARY ESTIMATE ONLY – THESE FIGURES USED FOR ILLUSTRATIVE PURPOSES

Contribution By Rolling Hills MSBU 15.3% Approx. Equivalent Potential Deer Run MSBU \$2.05M



3. Your Role In This Process

What Is An MSBU?



Services

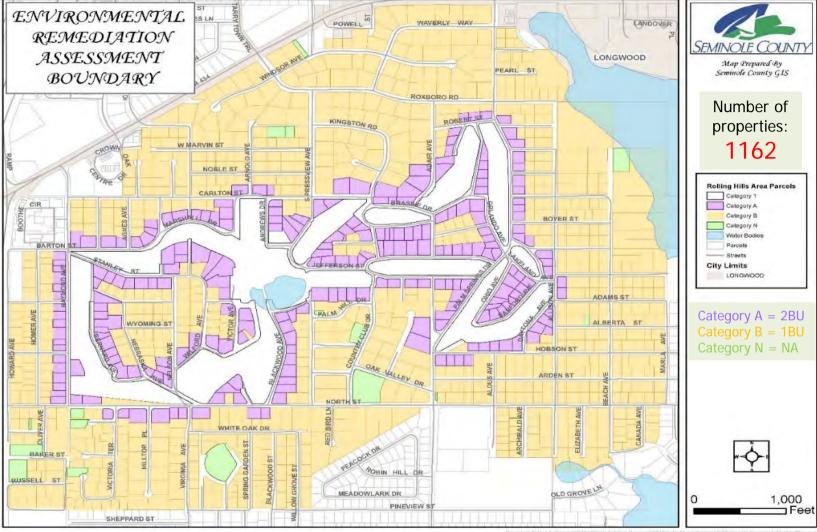
49

Benefit

Unit

S

B



ment Path L Indianasi CS163378 Instants West Recence (2018) Calmer Mailing Hills Charmon Concerning Adventing Hars in

Assessment Table

Potential assessment based on various environmental remediation cost outcomes Final Assessment would be determined by actual cost of environmental remediation

Project Cost	\$500K \$500K \$750K \$750K		\$1M \$1M		\$1.25M	\$1,500,000		
Installment Period	10	15	10	15	10	15	15	15 years
CATEGORY A								CATEGORY A
Assessment	\$712	\$712	\$1,068	\$1,068	\$1 <i>,</i> 423	\$1,423	\$1,779	\$2,135
Annual Installment	\$86	\$62	\$130	\$93	\$173	\$124	\$154	\$185*/yr
CATEGORY B								CATEGORY B
Assessment	\$356	\$356	\$534	\$534	\$712	\$712	\$890	\$1,068
Annual Installment	\$43	\$31	\$65	\$46	\$86	\$62	\$77	\$93*/yr
								*Includes financing fees

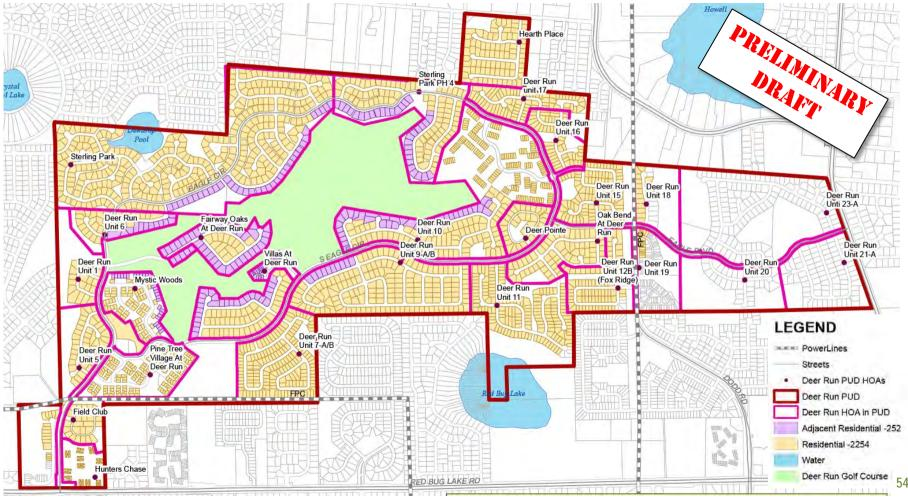
Resident Participation and Support



Rolling Hills MSBU Petition Results

	PETITION Outcome: April 4, 2018	
	Rolling Hills Proposed MSBU - PetitionTotal Responses918	
	FOR 878	75.5%
2	Against 40 Unknown 242	95.6%
	OPPOSED 282	

Deer Run Potential MSBU?



Golf Course Acquisition – Benefit Evaluation Procedure

Sch	nedule of Upcoming ject Milestones	20	21 JAN		FI	EB	MA	z ,	APR	MA	Y	JUN		JUL
	uary 2021 Week #	1 2	3 4	5	67	8 9	10 11 12	13 14	15 16 17 18	19 20 21	22 23	24 25 26 2	7 28 29 3	0 31 32 3
DUI	E DILIGENCE TIMELINE													
A1 1	Place Development Plans in Abeyance	J	an 1											
A2 (Community Interest Meeting for Purchase Consideration		_			Feb 9								
A3 9	Survey/Comment Period				5	1						1		
A4 I	Present Findings / Recommendation (BCC Meeting)				E	→ ◆	Feb 23							
- 6	IF Supported By Community and BCC:					F				-				
B1 1	MSBU Process for Community Financial Engagement					*	Duration	4 Mor	nths*					
B2	Property Appraisal					•	Duration:	2 Mon	iths*			H		
B3	Existing Structures Inventory and Preliminary Assessment					•	Duration:	2 Mon	iths*			Ч		
B4 1	Phase I Environmental Study					4	Duration:	2 Mon	iths*			H		
B5 I	Phase II Environmental Study (if required)					4	Duration	3 Mor	nths*	-				
B6	Boundary Survey					7	Duration:	1-2 M	onths*			-i		
B7 (Ground Water Modeling					Ð	Duration:	1-2 M	onths*			H		
B8 :	SJRWMD Water Matters Process					4	Duration	3 Mor	nths*	-	_	al l		
B9 (CUP Economic Analysis					-	1 Month*					-		
310	Table-top TMDL Benefit Analysis					2	Duration:	2 Mon	iths*			-		
311 1	Wetlands Analysis					4	Duration	: 3 Mor	iths*					
312	Presentation and BCC Direction											1	Jun 2	22

Your Input Opportunities

- 1. Participate in On-line Survey Until February 22, 2021:
 - https://www.surveymonkey.com/r/THCLHPV
- 2. <u>Comments and Questions Via Email:</u> Sherry Williams: swilliams02@seminolecountyfl.gov Rick Durr: rdurr@seminolecountyfl.gov

Thank You!