

Lyman High School January 24, 2024



TONIGHT'S AGENDA

- Welcome & Introductions
- **Review of Process**
- 3 Current Status
- Next Steps & Timeline
- For More Information...



TONIGHT'S AGENDA

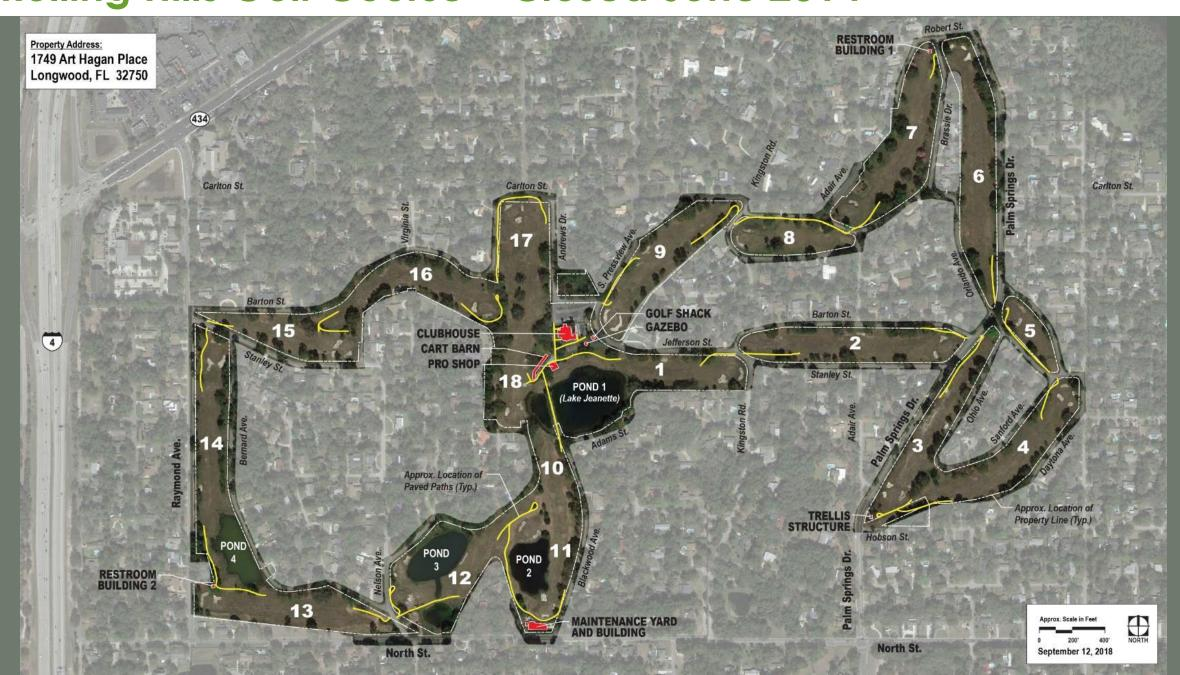
- Welcome & Introductions
- Review of Process
- 3 Current Status
- Next Steps & Timeline
- For More Information...



TONIGHT'S AGENDA

- Welcome & Introductions
- **P** Review of Process
- 3 Current Status
- Next Steps & Timeline
- For More Information...

Rolling Hills Golf Course - Closed June 2014







Parks Design Inspiration

Guided by the tradition of Classic Parks Design, Frederick Law Olmsted

Create designs that appear to have evolved through action of natural forces

Emphasize the indefinite edge of space, a sense of great extent beyond, gracefulness of gently modulated terrain

"To refresh and delight the eye, mind and spirit"



Rolling Hills Design Inspiration

Quiet Spaces, Meditation, Introspection and Florida's Natural Landscape













Rolling Hills Design Inspiration
Appreciating Special Moments, Sociable Places and Garden Architecture


























Approved Park Master Plan – Phase One





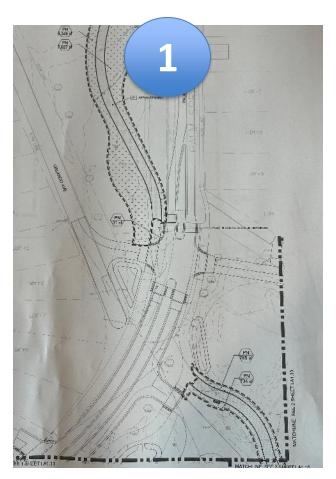
3 Current Status

Park Detail Design & Engineering Updates

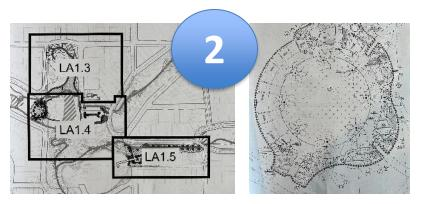
2024 Updated Park Master Plan – Phase One

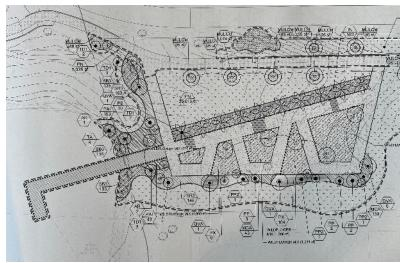


Design Status of 3 Park Construction Sets: Phase 1 Trail, Phase 1 Amenity Areas and Inclusive Playground




Streets & Trail Package: Streets, Traffic Calming, ADA Crossings, and the complete 12' Multi-Use Park Trail, Grading, Sod





Rolling Hills Phase 1 Park Amenities: Several initial feature areas with landscape, hardscape, parking &other furnishings, some secondary trails - 'finished'



Inclusive Playground Feature: Full Playground with restroom pavilion, play areas, landscape, hardscape, green infrastructure - 'finished'.

















Restroom Pavilion Gateway to Playground and Park









The Rolling Hill at Rolling Hills Park! Places for Free Play













3 Current Status

Park Detail Design & Engineering Updates

Roadway Detail Design & Engineering Updates

Parkway Streets, Trail Crossings and Park Working Together





Parkway Streets, Trail Crossings and Park Working Together











Project Location

Roadways are being converted to Parkways.

- Raymond Avenue
- North Street
- Palm Springs Drive





PROJECT GOALS

SAFETY



- Sidewalk connections
- Traffic calming
- School crossings

MOBILITY



- Active transportation
- Public friendly
- Trail connections

LIVABILITY



- Green streets
- Beautification
- Landscaping

INCLUDED IMPROVEMENTS



Roundabouts



New Medians and Boulevards with Curves



New and improved sidewalks



Additional Crosswalks



Added Areas of On-street Parking

Rolling Hills Area Roadway Improvements Phase 1 SEMINOLE COUNTY











OPEN HOUSE SUMMARY

- November 14, 2019
- Altamonte Elementary School
- Advertised through mailed postcards, flyers at schools, churches, and other locations, NextDoor, Facebook, and email
- 21 comment forms completed
- 93% rated meeting satisfactory or excellent

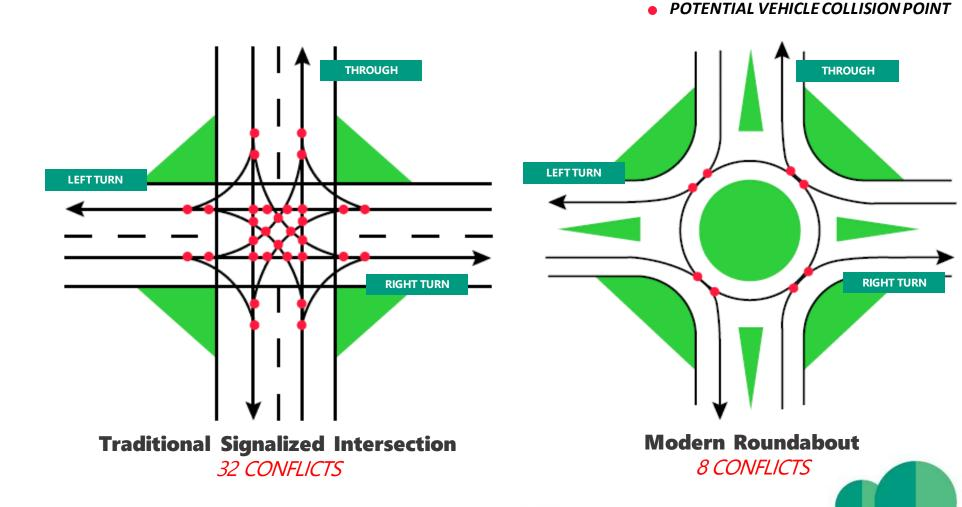
HYBRID PUBLIC MEETING SUMMARY

- July 18, 2022
- Waterstone Church and Virtually
- Advertised through mailed letters, project website, and social media
- 27 comment forms completed



Roundabout Safety Benefits

- Up to **90%** fewer fatalities
- Up to **76%** fewer injuries
- Up to **40%** fewer ped-bike crashes



Source: FHWA & FDOT



Roundabout Mobility Benefits



30-50% INCREASE in traffic capacity



IMPROVE TRAFFIC FLOW while maintaining slow speeds



LESS DELAY waiting at the intersection



REDUCED NEED for turn lanes

Additional Benefits



TRAFFIC CALMING



REDUCED LONG-TERM OPERATIONAL COSTS



AESTHETICALLY
PLEASING LANDSCAPE



IMPROVED
AIR QUALITY

Source: FHWA & FDOT

Rolling Hills Area Roadway Improvements Phase 1 SEMINOLE COLLINY



Roundabout Placement



Rolling Hills Area Roadway Improvements Phase 1 SEMINOLE COLLYY



Roundabout Placement

Placed where trails converge





Rolling Hills Area Roadway Improvements Phase 1 SEMINOLE COUNTY



Roundabout Placement

- Placed where trails converge
- Used on busiest roads

Trail Network

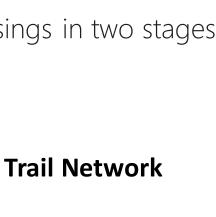
Major Roadways





Roundabout Placement

- Placed where trails converge
- Used on busiest roads
- Slower traffic
- Safer crossings in two stages







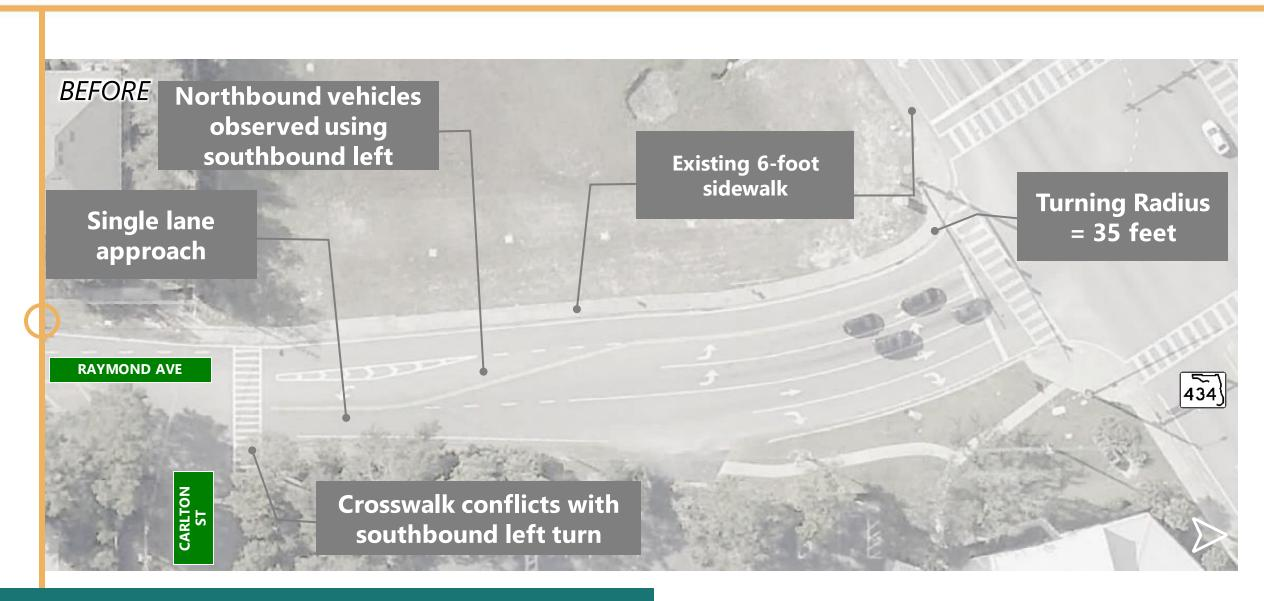
Roundabout Location



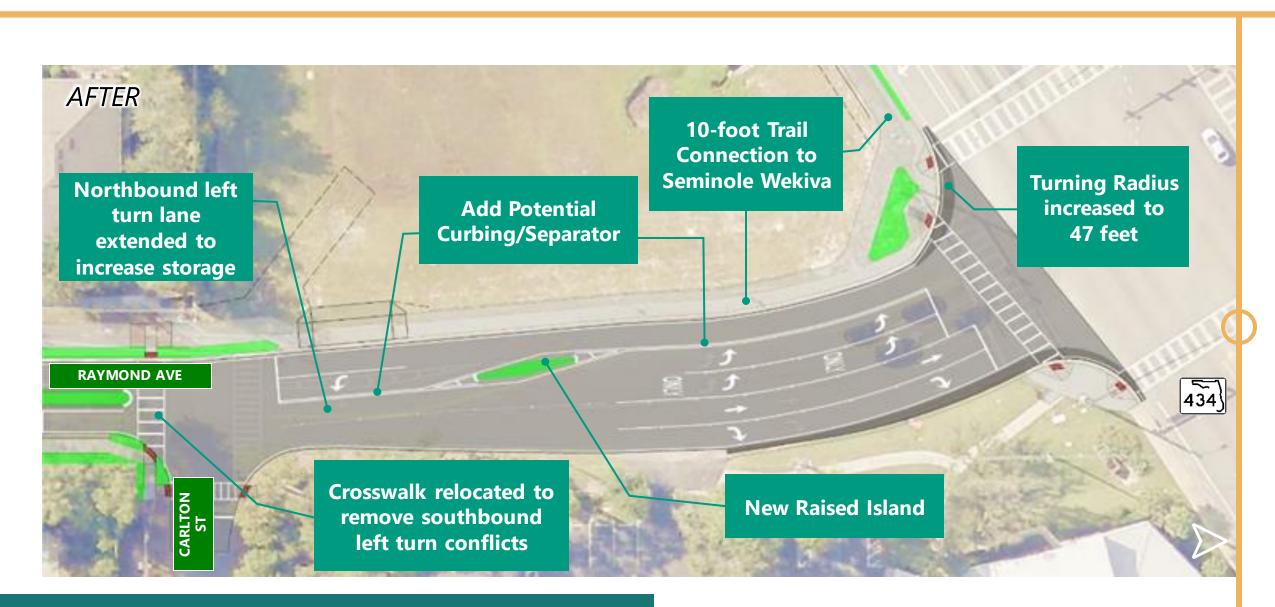




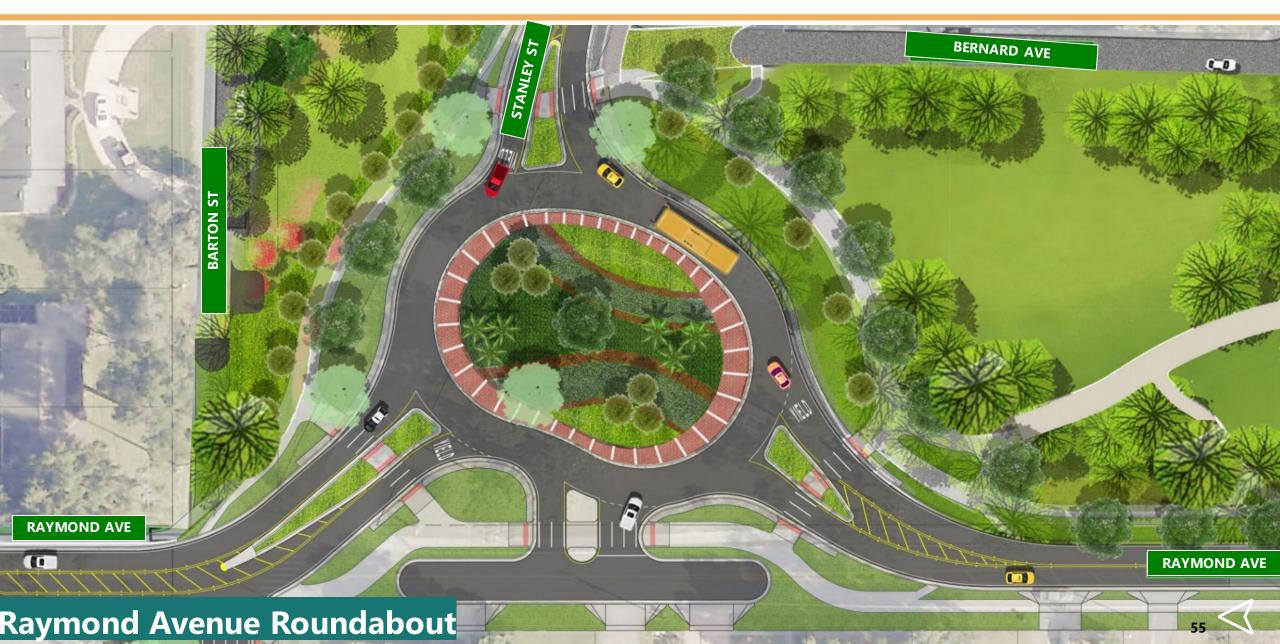


























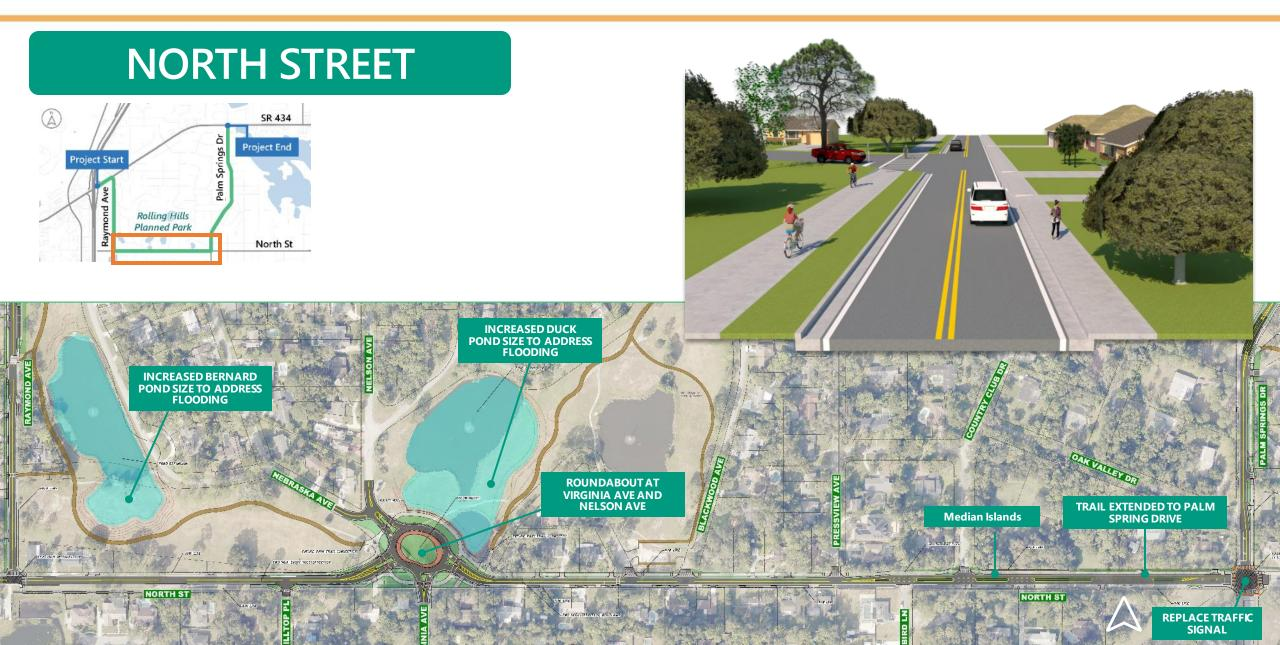


Rolling Hills Area Roadway Improvements Phase 1 SEMINOLE COLLYY





























Rolling Hills Area Roadway Improvements Phase 1 SEMINOLE COLUNTY

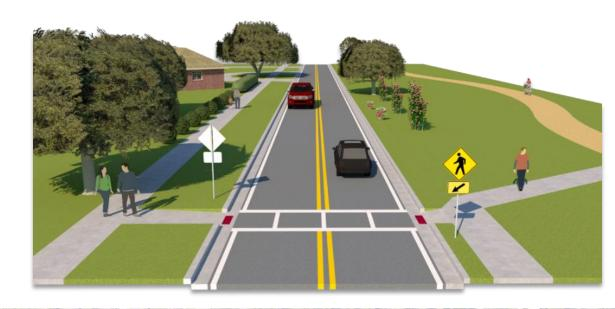




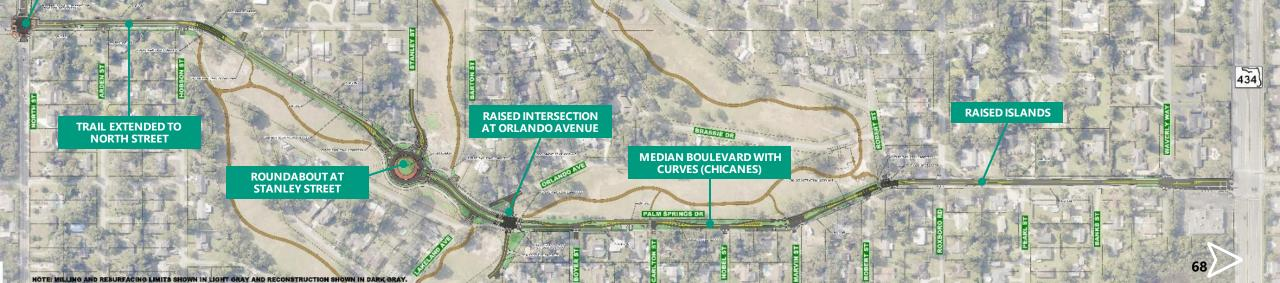


PALMS SPRINGS DRIVE





REPLACE TRAFFIC



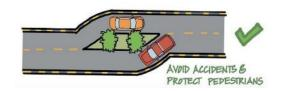
Rolling Hills Area Roadway Improvements Phase 1 SEMINOLE COLINIY







Benefits of Chicanes



- Slows vehicle traffic by causing vehicles to follow a curve
- Enhances neighborhood appearance through a visual narrowing of the street









TONIGHT'S AGENDA

- Welcome & Introductions
- Review of Process & Progress
- 3 Current Status
- Next Steps & Timeline
- For More Information...



Next Steps

- Parkway Streets + Full 12' Park Multi-Use Trail; Phase 1 Park Amenities; Inclusive Playground Construction Drawing Packages in Final Completion and Permitting
- Streets + Trail Improvements to Begin later in 2024
- Groundbreaking Ceremony
- Continued Phased Improvements



TONIGHT'S AGENDA

- Welcome & Introductions
- Review of Process & Progress
- 3 Current Status
- Next Steps & Timeline
- For More Information...





CONNECT WITH US

311 311

Facebook


Y

Twitter

YouTube

Nextdoor

O Instagram



For More Information:



Phone: (407) 665-2001

Email: projects@seminolecountyfl.gov

Web: www.seminolecountyfl.gov



Thank You!



www.rollinghillsparkplan.com

