

COUNTYWIDE SEPTEMBER 2020 DEVELOPMENT SERVICES OPEN FOR BUSINESS INDICATORS

BUILDING DIVISION

Permits Issued	2,865
Inspections Performed	7,998
Certificates of Occupancy Issued	100

DEVELOPMENT REVIEW ENGINEERING DIVISION

Flood Plain Reviews	5
Inspections Performed	246

PLANNING AND DEVELOPMENT DIVISION

NEW APPLICATIONS RECEIVED	
Pre-Applications	10
Land Use Amendments	0
Land Use Amendments & Rezones	1
Land Use Amendments & PD Rezones	0
Rezones	2
PD Rezones	2
Small Site Plans	1
Site Plans	1
Subdivision – PSP	2
Subdivision – Engineering	0
Subdivision – Final Plats	2
Minor Plat	1
Land Split	2
Vacates	1
Variances	9
Special Exceptions	1
Special Events, Arbor, Minor Amendments	
(Misc.)	4
New Code Enforcement Cases Opened	0

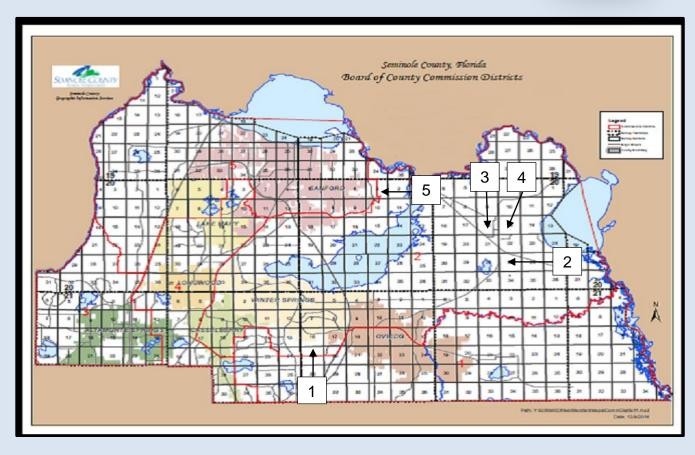
Kudos from our Customers

To Amie Brown – "You all are doing an awesome job! With the large volume of permits right now, we appreciate how quick and smooth everything is going. Just wanted to let you know." – Alison, Permits, Permits, Permits

DISTRICT TWO SEPTEMBER 2020 DEVELOPMENT SERVICES PROJECTS



DRC / PRE-APPLICATIONS AND PROJECTS STARTING CONSTRUCTION



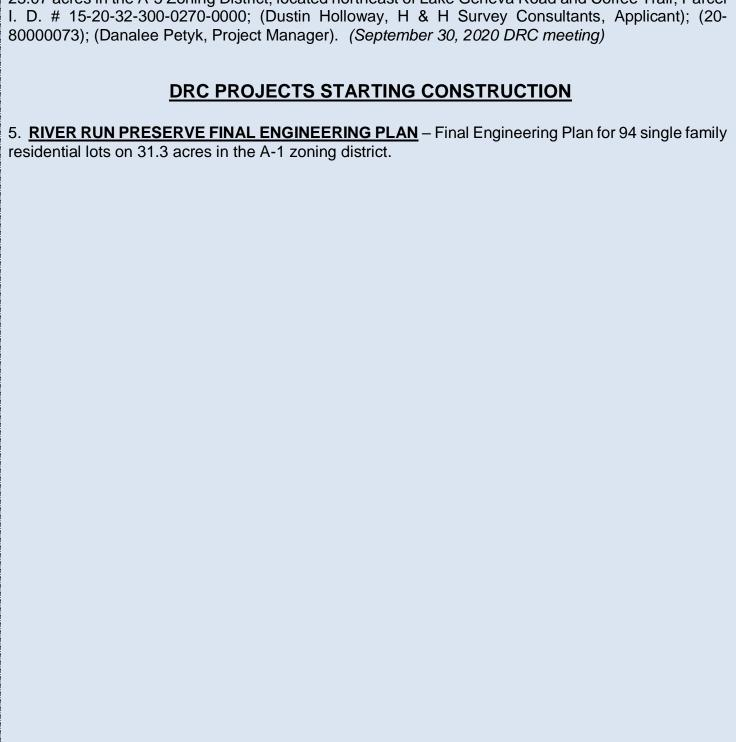
Note: Site locations are approximate

DRC / PRE-APPLICATIONS

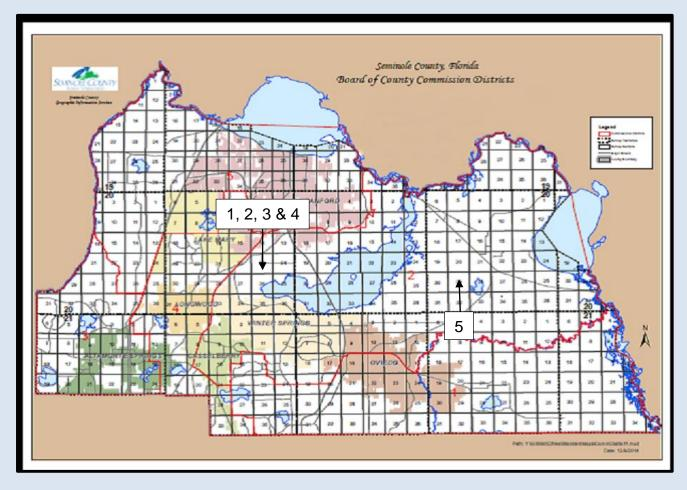
- 1. <u>HUEY MAGOO'S OVIEDO PRE-APPLICATION</u> Proposed Site Plan for a new restaurant with a drive-thru on .78 acres in the C-2 Zoning District; located on the southwest corner of Red Bug Lake Road and Vidina Place; Parcel I. D. # 17-21-31-5TS-0000-0020; (William Lowman Jr., Best Inv. Of Oviedo, Inc., Applicant, and Austin Hahn, Calichi Design Group, Consultant); (20-80000065); (Matt Davidson, Project Manager). (Comments Only September 9, 2020 DRC meeting)
- 2. <u>GENEVA SKI LAKE FINAL ENGINEERING</u> Proposed Final Engineering Plan for 12 single family lots on 113.59 acres in the A-5 Zoning District; located on the east side of N CR 426, south of E SR 46; Parcel I. D. # 27-20-32-300-0130-0000++; (Sadique Jaffer, Kirkman Colonial Partners, Applicant, and Kim Fischer, Cycorp Engineering, Inc., Consultant); (20-20500005); (Danalee Petyk, Project Manager). (September 16, 2020 DRC meeting)

DRC / PRE-APPLICATIONS - Continued

- 3. **SAMPSON CITY PRE-APPLICATION** Proposed Subdivision on 7.75 acres in the A-5 Zoning District; located northwest of Green Turtle Court and Old Geneva Road; Parcel I. D. # 16-20-32-501-0000-0010; (Robert & Donna Price and Bobby & Nancy Bunton, Applicants); (20-80000071); (Danalee Petyk, Project Manager). (September 30, 2020 DRC meeting)
- 4. RYDER'S RESERVE PRE-APPLICATION Proposed 4 single family residential lot Subdivision on 23.07 acres in the A-5 Zoning District; located northeast of Lake Geneva Road and Coffee Trail; Parcel 80000073); (Danalee Petyk, Project Manager). (September 30, 2020 DRC meeting)



BOARD ITEMS



Note: Site locations are approximate

PLANNING AND ZONING COMMISSION September 2, 2020

Countywide item:

<u>MOBILITY FEES LAND DEVELOPMENT CODE AMENDMENT</u> – Consider an Ordinance amending Chapter 120 (Road Impact Fees) of the Seminole County Land Development Code to replace Road Impact Fees with Mobility Fees; Countywide; (Bill Wharton, Project Manager) – *This item was withdrawn by staff*

1. <u>HIDDEN OAKS SUBDIVISION LARGE SCALE FUTURE LAND USE MAP AMENDMENT AND PD REZONE</u> — Consider a Large Scale Future Land Use Map Amendment from Low Density Residential and Industrial to Low Density Residential, and the associated Rezone from A-1 (Agriculture) and M-1 (Industrial) to PD (Planned Development) for a 109 lot single family residential subdivision on 31.52 acres, located approximately 1,000 feet southeast of N. Ronald Reagan Boulevard; (Z2020-15) (2020 FLUM-LS.03) (Craig Rouhier Jr., Applicant) (Matt Davidson, Project Manager) — The LUA portion of this request was Recommended for Approval. The Rezone portion of this request was continued to the October 7, 2020 Planning and Zoning Meeting.

CODE ENFORCEMENT SPECIAL MAGISTRATE September 10, 2020

The meeting was cancelled due to the Tolling of Code Enforcement Action under the COVID-19 Local State of Emergency Declaration.

BOARD OF COUNTY COMMISSIONERS September 22, 2020

Countywide item:

EAST LAKE MARY BLVD. SMALL AREA STUDY UPDATE – Presentation by Renaissance Planning Group; (David Nelson, Consultant) – *Briefing*

- 2. <u>RELEASE OF PERFORMANCE BOND FOR CADENCE PARK F.K.A. EVERGREEN</u> Authorize release of Performance Bond #CMS255480 for roads, streets, and drainage, in the amount of \$3,076,837.28 for Cadence Park f.k.a. Evergreen; (M/I Homes of Orlando, LLC, Applicant) (Danalee Petyk, Project Manager) *Approved*
- 3. <u>HIDDEN OAKS SUBDIVISION LARGE SCALE FUTURE LAND USE MAP AMENDMENT</u> Consider a Large Scale Future Land Use Map Amendment from Low Density Residential and Industrial to Low Density Residential on 31.52 acres, located approximately 1,000 feet southeast of N. Ronald Reagan Boulevard; (Z2020-15) (2020 FLUM-LS.03) (Craig Rouhier Jr., Applicant) (Matt Davidson, Project Manager) *Approved for Transmittal*

CODE ENFORCEMENT BOARD September 24, 2020

The meeting was cancelled due to the Tolling of Code Enforcement Action under the COVID-19 Local State of Emergency Declaration.

BOARD OF ADJUSTMENT September 28, 2020

- 4. <u>4800 CLIVEDEN LOOP</u> Request for a rear yard setback variance from fifteen (15) feet to four and one-half (4½) feet for an addition in the PD (Planned Development) district; BV2020-72 (Kimberly and Isiah Taylor, Applicants) (Angi Kealhofer, Project Manager) *Approved*
- 5. <u>470 S. COCHRAN RD</u> Request for a front yard setback variance from fifty (50) feet to twenty-five (25) feet for an addition in the A-5 (Rural Zoning Classification/Rural Subdivision Standards) district; BV2020-76 (Ian and Heather Clemens, Applicants) (Angi Kealhofer, Project Manager) *Approved*