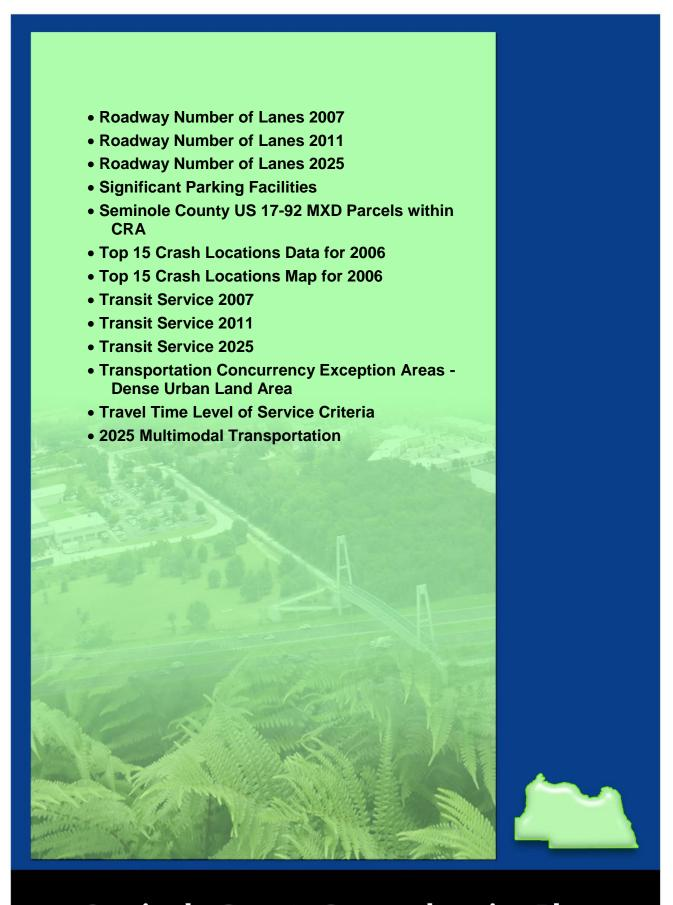
# TRANSPORTATION EXHIBITS:

- Airport, Port, and Rail Facilities, Evacuation Routes 2016
- Airport, Port and Rail Facilities, Evacuation Routes 2025
- Automobile Ownership Patterns
- Backlogged and Constrained Facilities
- Bicycle and Trail Facilities 2007
- Bicycle and Trail Facilities 2025
- Existing FDOT Functional Classifications
- Existing Roadway Level of Service 2007
- Future County Functional Classifications
- Future Enhanced Transit Corridor
- Functional Classifications County Roadways
- Functional Classifications State Roadways
- Generalized Maximum Service Volumes for County Arterial and Collector Roadways
- Generalized Maximum Service Volumes for State Roadways
- Greenways and Trails Linkages
- Level of Service Standards for State Highways
- Needed Unfunded Transportation Improvements
- Projected Roadway Level of Service 2025
- Roadway Maintenance Responsibilities



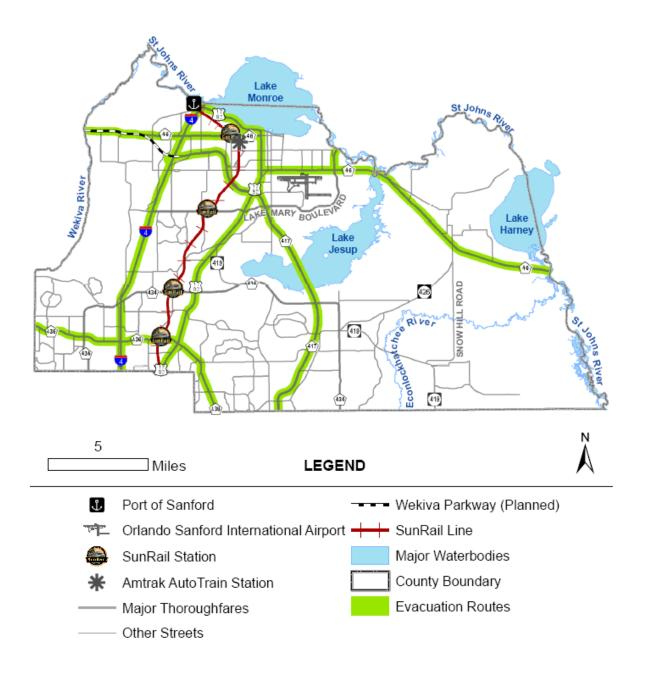
Seminole County Comprehensive Plan Exhibits



Seminole County Comprehensive Plan Exhibits



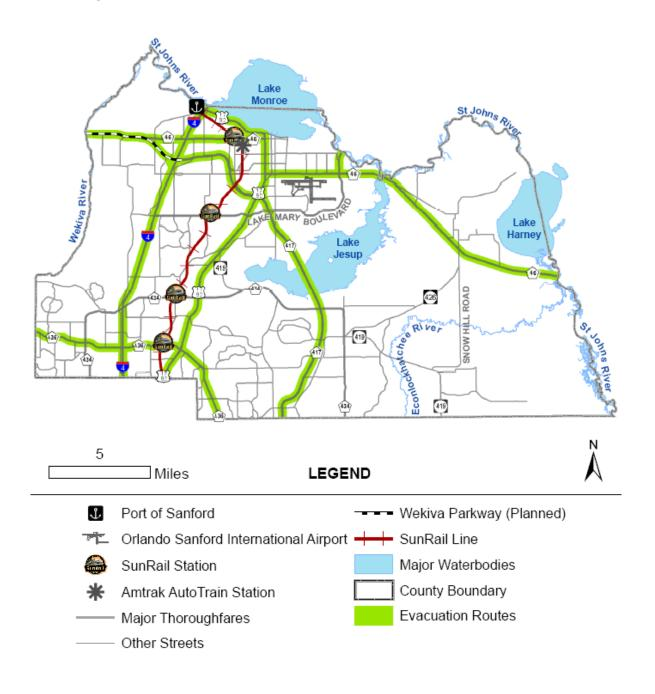
## Airport, Port, and Rail Facilities, Evacuation Routes 2016



TRA Exhibit-1 **TRANSPORTATION** 

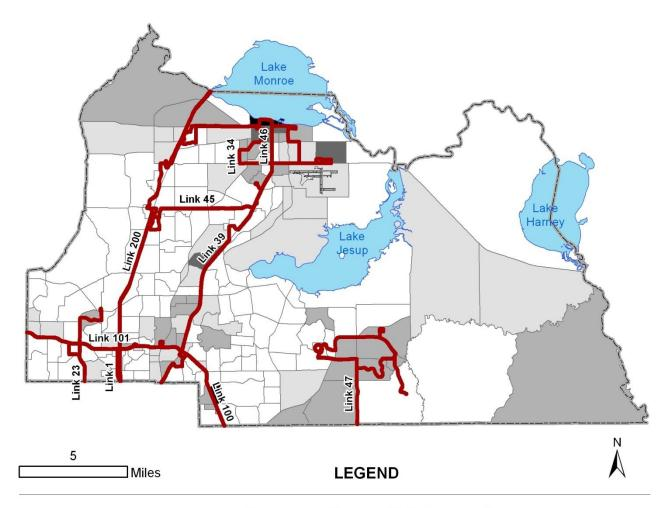


## Airport, Port, and Rail Facilities, Evacuation Routes 2025






#### **Automobile Ownership Patterns**



#### Percentage of Homes with No Automobiles



(Effective date of information: 03/2008)

TRA Exhibit-3 TRANSPORTATION



## **Backlogged and Constrained Facilities**

Existing (2007 and prior) Backlogged Facilities

				Numb	er of l	anes		Maintenar	nce of Ser	vice Thre	esholds
Roadway	Current LOS Standard	Year 2025 LOS Standard	Segment	2007	2011	2025	Special Designations	ADT Volume	Peak Hour, 2-Way	Peak Hour/Peak Direction Volume	Average Travel Speed
Interstate 4	D	E	Orange County Line to SR 436	6	6	8	Backlogged	127,288	9,137	5,440	N/A
	D	Е	SR 436 to SR 434	6	6	6	Backlogged	130,000	10,816	5,675	N/A
SR 46	D	E	Lake County Line to Orange Boulevard	2	2	4	Backlogged	23,475	2,148	1,322	N/A

Existing (2007 and prior) Constrained Facilities With Existing Acceptable Operating Conditions

Existing (20	l and p	, 0011	Strained Facilities With Ex	Acceptab	l operating			vice The	achalda
						Maintenar	ice of Ser	vice inf	esnoias
Roadway	Current LOS Standard			Number of Lanes	Special Designations	ADT Volume	Peak Hour, 2-Way	Peak Hour/Peak Direction Volume	Average Travel Speed
SR 434	E	E	Garden Street to Myrtle Street	2	Constrained	18,270	1,610	850	13
SR 46	D	Е	US 17-92 to Mellonville Avenue	4	Constrained	48,000	3,390	2,100	14
US 17-92	D	E	Lake Monroe to Park Drive	4	Constrained	48,000	3,390	2,000	10
Bear Lake Road	D+20%	Е	Orange County line to SR 436	2	Policy Constrained	19,360	1,610	900	10
Howell Branch Road*	D+20%	E	Orange County line to SR 436	4	Policy Constrained	42,560	3,390	2,100	10
Howell Branch Road	D+20%	Е	SR 436 to SR 426	4	Policy Constrained	42,560	3,390	2,100	10
Lake Howell Road	D+20%	E	Orange County line to SR 436	2	Policy Constrained	19,360	1,610	900	10
Lake Markham Road	D+20%	E	Markham Road to SR 46	2	Policy Constrained	19,360	1,610	900	10
Longwood Markham Road	D+20%	E	Markham Road to SR 46	2	Policy Constrained	19,360	1,610	900	10
Markham Road	E+20%	Е	Orange Boulevard to Markham Woods Rd	2	Policy Constrained	19,360	1,610	900	10



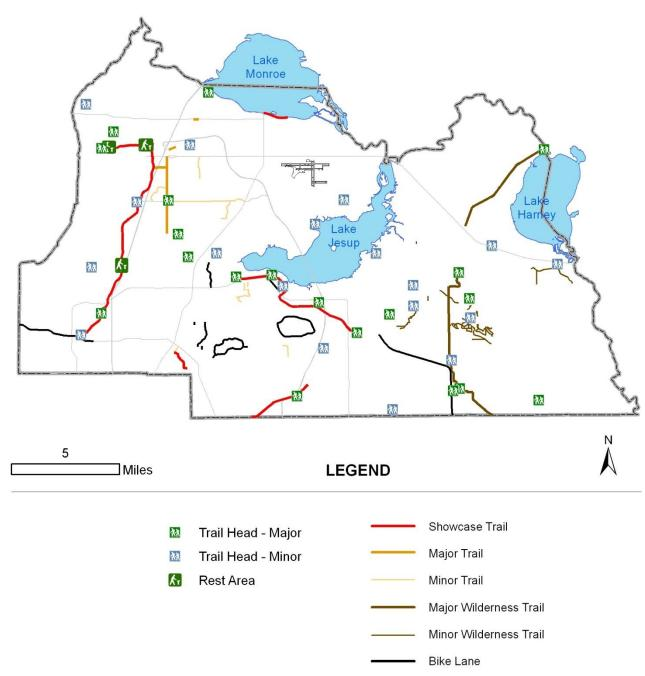
## Backlogged and Constrained Facilities, continued

Markham			Markham Woods Rd to		Policy				
Road	D+20%	E	Longwood Markham Road	2	Constrained	19,360	1,610	900	10
Markham					Policy				
Woods Road	E+20%	Е	SR 434 to Markham Road	2	Constrained	19,360	1,610	900	10
Palm Springs					Policy				
Drive	E+20%	Е	Central Parkway to SR 434	2	Constrained	19,360	1,610	900	10
Red Bug Lake					Policy				
Road	D+20%	Е	Eagle Circle to Tuskawilla Road	4	Constrained	42,560	3,390	2,100	10
South Lake					Policy				
Sylvan Drive	D+20%	Е	Orange Boulevard to SR 46	2	Constrained	19,360	1,610	900	10
					Policy				
Wymore Road	E	E	SR 436 to Orange County line	2	Constrained	19,360	1,610	900	10

All County facilities constructed or improved after December 15, 1999 that are located within the Wekiva River Protection Area other than Orange Boulevard and those roads scheduled for improvement in the Capital Improvements Element in effect on December 15, 1999 (such as County Road 46A) are permanently constrained to their existing laneage.

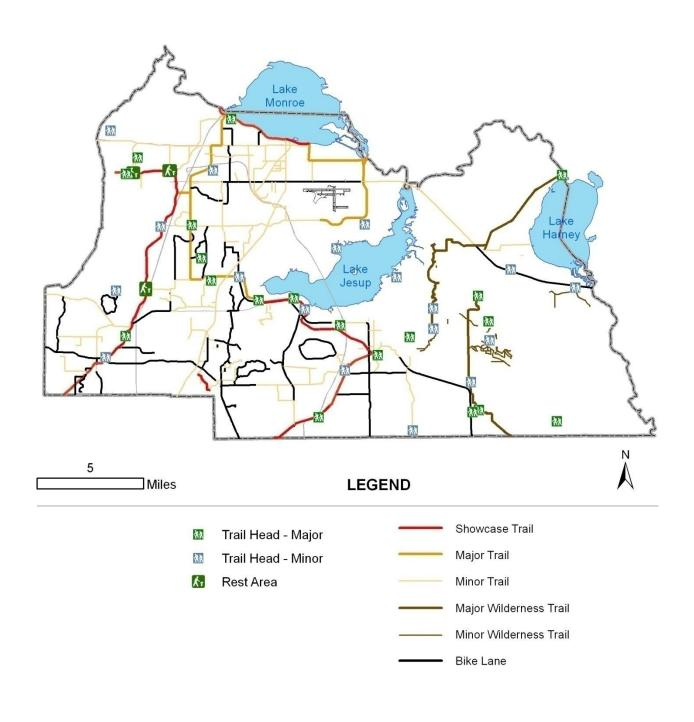


### **Bicycle and Trail Facilities 2007**



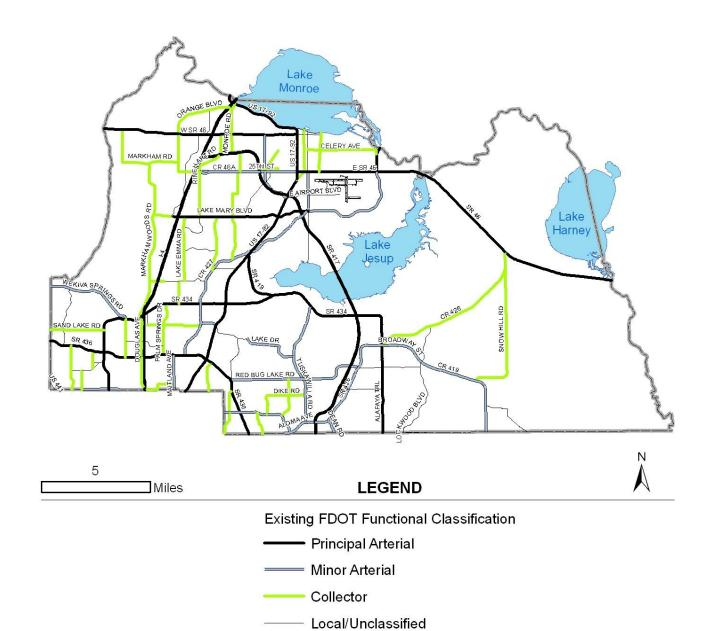


#### **Bicycle and Trail Facilities 2025**



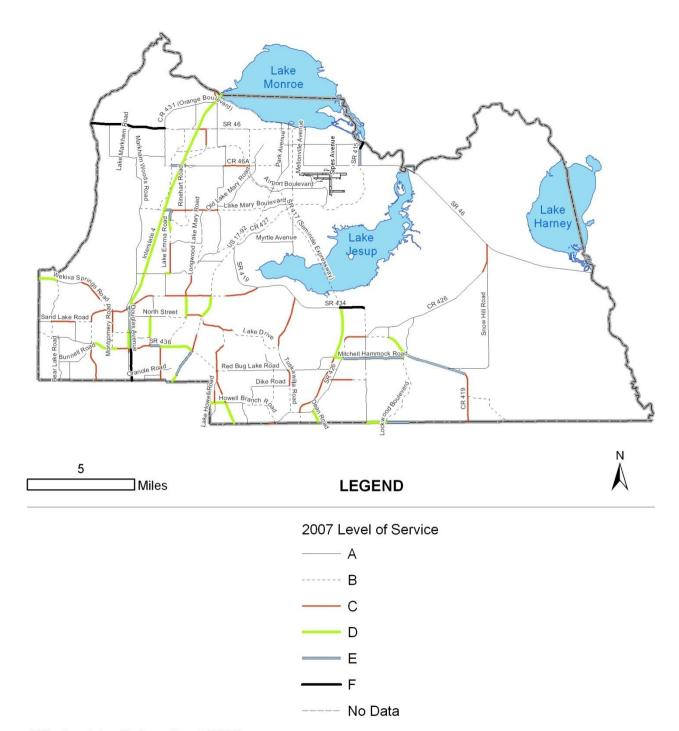


#### **Existing FDOT Functional Classifications**



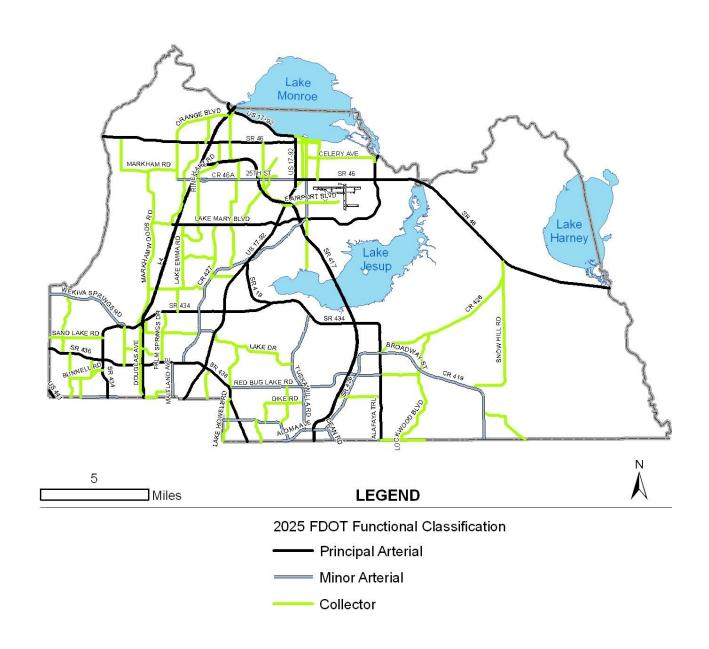


#### **Existing Roadway Level of Service 2007**



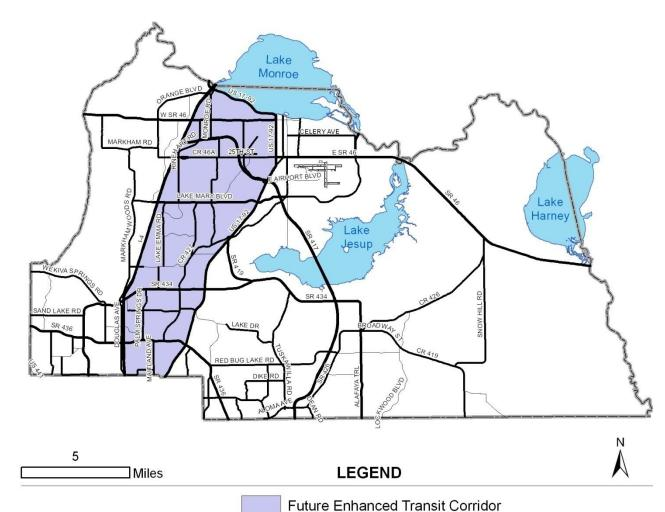


#### **Future County Functional Classifications**





#### **Future Enhanced Transit Corridor**



1 didire Efficienced Transit Comdon



### **Functional Classifications – County Roadways**

Roadway	From	То	Current FDOT Classification	Future County Classification
1st St (Sanford)	US 17-92 / SR 46	Mellonville Ave	Unclassified	Collector (3)
Airport Blvd	Mellonville Ave	CR 425 (Sanford Ave)	Unclassified	Collector
	CR 425 (Sanford Ave)	N US 17-92	Unclassified	Collector
	N US 17-92	CR 46A	Minor Arterial	Collector
	CR 46A	W SR 46	Minor Arterial	Collector
Bear Lake Rd	W SR 436	McNeil Rd	Urban Collector	Collector
	McNeil Rd	Bunnell Rd	Urban Collector	Collector
	Bunnell Rd	Orange County Boundary		Collector
Bunnell Rd	Bear Lake Rd	Eden Park Ave	Unclassified	Collector
	Eden Park Ave	West Town Pkwy	Unclassified	Collector
Central Pkwy	Montgomery Rd	Douglas Ave	Unclassified	Collector
0. 5.1	Douglas Ave	Palm Springs Dr	Unclassified	Collector
Chapman Rd	W SR 426	SR 434 (Alafaya Tri)	Unclassified	Collector
CR 15 (Monroe Rd)	US 17-92	W SR 46	Urban Collector	Collector
CR 15 (Upsala Rd)	W SR 46	CR 46A	Urban Collector	Collector
CR 15 (Country Club Rd)	CR 46A	Lake Mary Blvd	Urban Collector	Collector
	Lake Mary Blvd Broadmoor Dr	Broadmoor Dr CR 427	Urban Collector Urban Collector	Collector Collector
CR 46A (25th St)	US 17-92 (French Ave)	Old Lake Mary Rd	Urban Minor Arterial	Minor Arterial
CR 46A (25III 5I)	,	CR 15 (Upsala Rd)	Urban Minor Arterial	Minor Arterial
CR 46A	Old Lake Mary Rd CR 15 (Upsala Rd)	Rinehart Rd	Urban Minor Arterial	Minor Arterial
CK 40A	Rinehart Rd	CR 431 (Orange Blvd)	Urban Collector	Arterial
CR 419 (Broadway St E)	Central Ave	Reed Ave	Urban Minor Arterial	Minor Arterial
CR 419 (Bloadway St L)	Reed Ave	Lockwood Blvd	Urban Minor Arterial	Minor Arterial
CR 419	Lockwood Blvd	2nd St	Urban Minor Arterial	Minor Arterial
OK 413	2nd St	Riverwoods Dr	Urban Minor Arterial	Minor Arterial
	Riverwoods Dr	Orange County Boundary		Minor Arterial
CR 415 (13th St)	US 17-92	Park Ave	Urban Collector	Collector
	Park Ave	Sanford Ave	Urban Collector	Collector
CR 415 (Celery Ave)	Sanford Ave	Mellonville Ave	Urban Collector	Collector
( , ,	Mellonville Ave	Sipes Ave	Urban Collector	Collector
	Sipes Ave	Beardall Ave	Urban Collector	Collector
	Beardall Ave	SR 415	Urban Collector	Collector
CR 425 (Sanford Ave)	E 1st St	SR 46 (E 25th St)	Unclassified	Collector (3)
,	SR 46 (E 25th St)	E Airport Blvd	Urban Major Arterial	Arterial
	E Airport Blvd	CR 427	Urban Major Arterial	Arterial
		Lake Jesup Park (End of		
	E Lake Mary Blvd	Road)	Unclassified	Collector (1)
CR 426 (Geneva Dr)	CR 419 (Broadway St E)	Lockwood Blvd	Urban Collector	Collector
CR 426	Lockwood Blvd	Old Mims Rd	Urban Collector	Collector
	Old Mims Rd	Snow Hill Rd	Urban Collector	Collector
	Snow Hill Rd	E SR 46	Rural Major Collector	Major Collector
CR 427 (Maitland Ave)	Orange County Boundary	SR 436 (Altamonte Dr)	Urban Minor Arterial	Minor Arterial
CR 427 (Ronald Reagan Blvd)	SR 436 (E Altamonte Dr)	North St	Urban Minor Arterial	Minor Arterial
	North St	SR 434	Urban Minor Arterial	Minor Arterial
	SR 434	Longwood Hills Rd	Urban Minor Arterial	Minor Arterial
	Longwood Hills Rd	Longwood Lake Mary Rd		Minor Arterial
	Longwood Lake Mary Rd	US 17-92	Urban Minor Arterial	Minor Arterial
	US 17-92	Hester Ave	Urban Minor Arterial	Minor Arterial
OD 404 (Occurs Dhad)	Hester Ave	Sanford Ave	Urban Minor Arterial	Minor Arterial
CR 431 (Orange Blvd)	CR 46A / Heathrow Blvd	Markham Rd	Urban Collector	Collector
	Markham Rd	W SR 46	Urban Collector	Collector
	W SR 46 Orogon St	Oregon St	Urban Collector	Collector
Doop Pd	Oregon St	CR 15	Urban Collector	Collector Minor Arterial
Dean Rd	SR 426 (Aloma Ave)	McCulloch Rd	Urban Minor Arterial	Minor Arterial
Dike Rd	Tuskawilla Rd	Dodd Rd	Urban Collector	Collector
Dodd Pd	Dodd Rd	Howell Branch Rd	Urban Collector	Collector
Dodd Rd	Red Bug Lake Rd CR 427 (Ronald Reagan	Howell Branch Rd	Urban Collector	Collector
Dog Track Rd	Blvd)	US 17-92	Urban Minor Arterial	Minor Arterial
Dog Hack Nu	Divu)	00 17-32	Orban Minor Arterial	IVIIIIOI AITEIIAI

TRA Exhibit-12 TRANSPORTATION

#### SEMINOLE COUNTY COMPREHENSIVE PLAN



Roadway	From	То	Current FDOT Classification	Future County Classification
Douglas Ave	SR 434	North St	Urban Collector	Collector
	North St	Citrus St	Urban Collector	Collector
	Citrus St	SR 436	Urban Collector	Collector (3)
		Orange County Boundary		<b>-</b>
Eastbrook Blvd	Howell Branch Rd	(Seagrape Dr)	Urban Collector	Collector (1)
		Oranga Caunty Payindany		
Edon Dork Avo	Puppell Dd	Orange County Boundary	Urban Callastar	Collector
Eden Park Ave	Bunnell Rd	(American Elm Dr)	Urban Collector	Collector
EE Williamson Rd	Markham Woods Rd	Tollgate Trl	Urban Collector	Collector
5 . 0	Tollgate Trl	Rangeline Rd	Unclassified	Collector
Fort Christmas Rd	Lake Mills Rd	Orange County Boundary		Collector
General Hutchison Pkwy	CR 427	US 17-92	Unclassified	Collector
Green Way Blvd	Longwood Lake Mary Rd	Lake Emma Rd	Unclassified	Collector
Greenwood Blvd	W Lake Mary Blvd	Lake Emma Rd	Unclassified	Collector
	Oren as County Boundary			
Hawall Dranch Dd	Orange County Boundary	Laka Hawall Dal	Hoban Minan Antarial	Minar Artarial (4)
Howell Branch Rd	(Lakemont Ave)	Lake Howell Rd	Urban Minor Arterial	Minor Arterial (1)
	Lake Howell Rd	SR 436	Urban Minor Arterial	Minor Arterial
	SR 436	Eastbrook Blvd	Urban Minor Arterial	Minor Arterial
	Eastbrook Blvd	Dodd Rd	Urban Minor Arterial	Minor Arterial
	Dodd Rd	SR 426 (Aloma Ave)	Urban Minor Arterial	Minor Arterial
Hunt Club Blvd	Wekiva Springs Rd	E/W Wekiva Tr	Unclassified	Collector
	E/W Wekiva Tr	Sand Lake Rd	Unclassified	Collector
	Sand Lake Rd	W SR 436	Unclassified	Collector
International Pkwy	W Lake Mary Blvd	CR 46A	Urban Collector	Collector (4)
	CR 46A	W SR 46	Urban Collector	Collector
Lake Dr	Seminola Blvd	Tuskawilla Rd	Urban Minor Arterial	Collector
Lake Emma Rd	W Lake Mary Blvd	Greenwood Blvd	Urban Collector	Collector
	Greenwood Blvd	Sand Pond Rd	Urban Collector	Collector
	Sand Pond Rd	Green Way Blvd	Urban Collector	Collector
	Green Way Blvd	Longwood Hills Rd	Urban Collector	Collector
Lake Howell Rd	SR 436	Orange County Boundary	Urban Minor Arterial	Minor Arterial
Lake Mary Blvd	Markham Woods Rd	I-4	Urban Collector	Collector
		Rinehart Rd / Greenwood		
	I-4	Blvd	Urban Principal Arterial Other	Principal Arterial
	Rinehart Rd / Greenwood			
	Blvd	CR 15 (Country Club Rd)	Urban Principal Arterial Other	Principal Arterial
	05.45.40			
	CR 15 (Country Club Rd)	US 17-92	Urban Principal Arterial Other	Principal Arterial
	US 17-92	CR 425 / Sanford Ave	Urban Principal Arterial Other	Principal Arterial
	CR 425 / Sanford Ave	Red Cleveland Blvd	Minor Arterial	Principal Arterial
L L MILL D.	Red Cleveland Blvd	E SR 46 / SR 415	Minor Arterial	Principal Arterial
Lake Mills Rd	CR 419	Fort Christmas Rd	Unclassified	Collector
Lockwood Blvd	N CR 426	W CR 419	Unclassified	Collector (3)
	W CR 419	E Mitchell Hammock Rd	Unclassified	Collector (3)
	E Mitchell Hammock Rd	McCulloch Rd	Urban Collector	Collector (3)
Longwood Hills Rd	Rangeline Rd	Lake Emma Rd	Unclassified	Collector
	Lake Emma Rd	CR 427 (Ronald Reagan	Unalogoified	Collector
		Blvd)	Unclassified	Collector
Longwood Lake Mary Rd	W Lake Mary Blvd	Green Way Blvd	Urban Collector	Collector
	Green Way Blvd	CR 427 (Ronald Reagan Blvd)	Urban Collector	Collector
Longwood Markham Dd				
Longwood Markham Rd	W SR 46	Markham Rd	Urban Collector	Collector
Markham Rd	Longwood Markham Rd	Markham Woods Rd	Urban Collector	Collector
	Markham Woods Rd	Orange Blvd	Urban Collector	Collector
Markham Woods Rd	Markham Rd	W Lake Mary Blvd	Urban Collector	Collector
	W Lake Mary Blvd	EE Williamson Rd	Urban Collector	Collector
	EE Williamson Rd	SR 434	Urban Collector	Collector
McCulloch Rd	SR 434 (Alafaya Trl)	Lockwood Blvd	Unclassified	Collector
Mellonville Ave	SR 46 (E 25th St)	E Seminole Blvd	Urban Collector	Collector (3)

TRA Exhibit-13 TRANSPORTATION
Last amended on 12/09/2008 by Ord. 2008-44



Roadway	From	То	Current FDOT Classification	Future County Classification
Montgomery Rd	W SR 436	Central Pkwy	Urban Collector	Collector
	Central Pkwy	SR 434	Urban Collector	Collector
North St	Raymond Ave	Palm Springs Dr CR 427 (Ronald Reagan	Urban Collector	Collector (1)
	Palm Springs Dr	Blvd)	Urban Collector	Collector
Old Lake Mary Rd	Country Club Rd	W Airport Blvd	Unclassified	Collector
•	W Airport Blvd	CR 46A (W 25th St)	Unclassified	Collector
Oranole Rd	Wymore Rd	CR 427 (Maitland Ave)	Urban Collector	Collector
Oregon St	SR 46	Orange Blvd	Unclassified	Collector
Oxford Rd	SR 436	Derbyshire Road	Urban Collector	Collector
Palm Springs Dr	W SR 434	North St	Urban Collector	Collector
	North St	Central Parkway	Urban Collector	Collector
	Central Parkway	SR 436 (E Altamonte Dr)	Urban Collector	Collector
Park Ave	Seminole Blvd	E 25th St	Urban Collector	Collector
Park Dr	E 25th St	US 17-92	Urban Collector	Collector
Pearl Lake Causeway	McNeil Rd	W SR 436	Urban Collector	Collector
Rangeline Rd	W SR 434	EE Williamson Rd	Urban Collector	Collector (3)
Raymond Ave	W SR 434	North St	Unclassified	Collector (1)
Red Bug Lake Rd	SR 436	N Eagle Cir	Urban Minor Arterial	Minor Arterial
	N Eagle Cir	Tuskawilla Rd	Urban Minor Arterial	Minor Arterial
	Tuskawilla Rd	SR 426 (W Broadway St)	Urban Minor Arterial	Minor Arterial
Rinehart Rd	W SR 46	SR 417	Urban Collector	Collector
	SR 417	CR 46A	Urban Collector	Collector
	CR 46A	Anderson Ln	Urban Collector	Collector (3)
	Anderson Ln	W Lake Mary Blvd	Urban Collector	Collector (3)
Sand Lake Rd	Hunt Club Blvd	SR 434	Urban Collector	Collector
Seminola Blvd	US 17-92	Lake Dr	Unclassified	Collector
Seminole Blvd	N US 17-92	N Mellonville Ave	Unclassified	Collector (3)
Slavia Road	Red Bug Lake Rd	W SR 426	Urban Collector	Collector
Snow Hill Rd	CR 419	CR 426	Urban Collector	Collector
Southwest Rd	W 20th St	Tangerine Ave	Urban Collector	Collector
Tuskawilla Rd	SR 426 (Aloma Ave)	Dike Rd	Urban Minor Arterial	Minor Arterial
	Dike Rd	Red Bug Lake Rd	Urban Minor Arterial	Minor Arterial
	Red Bug Lake Rd	E Lake Dr	Urban Minor Arterial	Minor Arterial
	E Lake Dr	Winter Springs Blvd	Urban Minor Arterial	Minor Arterial
	Winter Springs Blvd	W SR 434	Urban Minor Arterial	Minor Arterial
Wekiva Springs Rd	Orange County Boundary Hunt Club Blvd / Miami	Hunt Club Blvd / Miami Springs Dr	Urban Minor Arterial	Minor Arterial
	Springs Dr	Fox Valley Dr E Lake Brantley Dr /	Urban Minor Arterial	Minor Arterial
	Fox Valley Dr E Lake Brantley Dr /	Sabal Palm Dr	Urban Minor Arterial	Minor Arterial
	Sabal Palm Dr	SR 434	Urban Minor Arterial	Minor Arterial
Winter Park Dr	SR 436	Seminola Blvd	Unclassified	Collector (3)
West Town Pkwy	Bunnell Rd	SR 434	Unclassified	Collector
Wymore Rd	Orange County Boundary	( SR 436	Urban Collector	Collector

<sup>(1)</sup> Not included in Concurrency/Road Impact Fee Network

**Bold text** shows FDOT roadway classifications that have been updated since the previous comprehensive plan.

TRA Exhibit-14 **TRANSPORTATION** 

<sup>(2)</sup> Rural Road

<sup>(3)</sup> City Maintained (4) Private Road



### **Functional Classifications – State Roadways**

Roadway	From	То	Exisitng FDOT Classification	Future County Classification
I-4 (SR 400)	Orange County Boundary	SR 436 (Altamonte Dr E)	Urban Principal Arterial Interstate	Principal Arterial
(211 122)	SR 436 (Altamonte Dr E)	SR 434	Urban Principal Arterial Interstate	Principal Arterial
	SR 434	W Lake Mary Blvd	Urban Principal Arterial Interstate	Principal Arterial
	W Lake Mary Blvd	CR 46A	Urban Principal Arterial Interstate	Principal Arterial
	CR 46A	SR 46	Urban Principal Arterial Interstate	Principal Arterial
			-	•
	SR 46	US 17-92	Urban Principal Arterial Interstate	Principal Arterial
	US 17-92	Volusia County Boundary	Urban Principal Arterial Interstate	Principal Arterial
JS 17-92	Orange County Boundary	SR 436 (Altamonte Dr E)	Urban Principal Arterial Other	Principal Arterial
	SR 436 (Altamonte Dr E)	Dogtrack Rd / Seminola Blvd	Urban Principal Arterial Other	Principal Arterial
	Dogtrack Rd / Seminola Blvd	E SR 434	Urban Principal Arterial Other	Principal Arterial
	E SR 434	SR 419	Urban Principal Arterial Other	Principal Arterial
		CR 427 (Ronald Reagan	·	•
	SR 419	Blvd)	Urban Principal Arterial Other	Principal Arterial
	CR 427 (Ronald Reagan Blvd)	,	Urban Principal Arterial Other	Principal Arterial
	County Home Rd	Lake Mary Blvd	Urban Principal Arterial Other	Principal Arterial
IC 47 00 (C Oder de De)	·			
JS 17-92 (S Orlando Dr)	Lake Mary Blvd	Airport Blvd	Urban Principal Arterial Other	Principal Arterial
JS 17-92 (French Ave)	Airport Blvd	25th St	Urban Principal Arterial Other	Principal Arterial
	25th St	W SR 46	Urban Principal Arterial Other	Principal Arterial
JS 17-92	W SR 46	I-4	Urban Principal Arterial Other	Principal Arterial
	I-4	Volusia County Boundary	Urban Principal Arterial Other	Principal Arterial
JS 441 (Orange Blossom		•	•	•
Γrail)	Orange County Boundary	Orange County Boundary	Unclassified	Arterial (1)
SR 46	Lake County Boundary	Orange Blvd	Urban Principal Arterial Other	Principal Arterial
	Orange Blvd	Lake Forest Blvd	Urban Principal Arterial Other	Principal Arterial
	Lake Forest Blvd	I-4	Urban Principal Arterial Other	Principal Arterial
			-	•
	1-4	CR 15 (Upsala Rd)	Urban Principal Arterial Other	Principal Arterial
	CR 15 (Upsala Rd)	Airport Blvd	Urban Principal Arterial Other	Principal Arterial
	Airport Blvd	US 17-92	Urban Principal Arterial Other	Principal Arterial
SR 46 (25th St)	US 17-92	Sanford Ave	Urban Principal Arterial Other	Principal Arterial
	Sanford Ave	Beardall Ave	Urban Principal Arterial Other	Principal Arterial
SR 46	Beardall Ave	SR 415	Urban Principal Arterial Other	Principal Arterial
	SR 415	W Osceola Rd	Urban Principal Arterial Other	Principal Arterial
	W Osceola Rd	N CR 426	Urban Principal Arterial Other	Principal Arterial
	N CR 426	Volusia County Boundary	Rural Minor Arterial	Minor Arterial
SR 414 (Maitland Blvd)	Orange County Boundary	Orange County Boundary	Urban Minor Arterial	Minor Unlisted (1)
		<u> </u>	Urban Minor Arterial	
SR 415	Volusia County Boundary	CR 415 (Celery Ave)		Minor Arterial
	CR 415 (Celery Ave)	E SR 46	Unclassified	Arterial
			Urban Principal Arterial Other	
SR 417	Orange County Boundary	SR 426 (Aloma Ave)	Freeways and Expressways	Principal Arterial
(Seminole Expressway)			Urban Principal Arterial Other	
	SR 426 (Aloma Ave)	Red Bug Lake Rd	Freeways and Expressways	Principal Arterial
	,	ū	Urban Principal Arterial Other	•
	Red Bug Lake Rd	W SR 434	Freeways and Expressways	Principal Arterial
	Ned bug Lake Nd	CR 427 (Ronald Reagan	Urban Principal Arterial Other	i ilicipai Arteriai
	W CD 424	,		Daineinel Astesial
	W SR 434	Blvd)	Freeways and Expressways	Principal Arterial
			Urban Principal Arterial Other	
	CR 427 (Ronald Reagan Blvd)	US 17-92	Freeways and Expressways	Principal Arterial
			Urban Principal Arterial Other	
	US 17-92	CR 46A (W 25th St)	Freeways and Expressways	Principal Arterial
			Urban Principal Arterial Other	
	CR 46A (W 25th St)	Rinehart Rd	Freeways and Expressways	Principal Arterial
			Urban Principal Arterial Other	
	Rinehart Rd	I-4	Freeways and Expressways	Principal Arterial
SR 419		US 17-92	Urban Principal Arterial Other	Principal Arterial
SR 426 (Aloma Ave)		Howell Branch Rd / Hall Rd		
ALO (AIOITIA AVE)	Old Howell Branch Rd		Minor Arterial	Minor Arterial
	Howell Branch Rd / Hall Rd	Tuskawilla Rd	Minor Arterial	Minor Arterial
	Tuskawilla Rd	SR 417	Minor Arterial	Minor Arterial
SR 426	SR 417	Dean Rd	Minor Arterial	Minor Arterial
	Dean Rd	Chapman Rd	Minor Arterial	Minor Arterial
		Mitchell Hammock Rd	Minor Arterial	Minor Arterial
	Chapman Rd	WINCHEIL FIGHTINGON ING		
SR 426 (Broadway St)				Minor Arterial
SR 426 (Broadway St)	Mitchell Hammock Rd	Winter Springs Blvd	Minor Arterial	Minor Arterial
SR 426 (Broadway St)	Mitchell Hammock Rd Winter Springs Blvd	Winter Springs Blvd S Lake Jessup Ave	Minor Arterial Minor Arterial	Minor Arterial
SR 426 (Broadway St)  SR 434 (Forest City Rd)	Mitchell Hammock Rd	Winter Springs Blvd	Minor Arterial	

TRA Exhibit-15 TRANSPORTATION

### SEMINOLE COUNTY COMPREHENSIVE PLAN



Roadway	From	То	Exisitng FDOT Classification	Future County Classification
SR 434	W SR 436	Sand Lake Rd Wekiva Springs Rd /	Urban Principal Arterial-Other	Principal Arterial
	Sand Lake Rd	Montgomery Rd	Urban Principal Arterial-Other	Principal Arterial
	Wekiva Springs Rd /	Douglas Ave / Markham	•	·
	Montgomery Rd	Woods Rd	Urban Principal Arterial-Other	Principal Arterial
	Douglas Ave / Markham Wood	11-4	Urban Principal Arterial-Other	Principal Arterial
	I-4	Palm Springs Dr CR 427 (Ronald Reagan	Urban Principal Arterial-Other	Principal Arterial
	Palm Springs Dr	Blvd)	Urban Principal Arterial-Other	Principal Arterial
	CR 427 (Ronald Reagan Blvd)	US 17-92	Urban Principal Arterial-Other	Principal Arterial
	US 17-92	SR 419	Urban Principal Arterial-Other	Principal Arterial
	SR 419	Tuskawilla Rd	Urban Principal Arterial-Other	Principal Arterial
	Tuskawilla Rd	SR 417	Urban Principal Arterial-Other	Principal Arterial
	SR 417	De Leon St	Urban Principal Arterial-Other	Principal Arterial
SR 434 / SR 419 (Central				
Ave N)	De Leon St	Broadway St	Urban Principal Arterial-Other	Principal Arterial
SR 434 (Central Ave S)	Broadway St	Mitchell Hammock Rd	Urban Principal Arterial-Other	Principal Arterial
SR 434 (Alafaya Trl)	Mitchell Hammock Rd	Chapman Rd	Urban Principal Arterial-Other	Principal Arterial
	Chapman Rd	McCulloch Rd	Urban Principal Arterial-Other	Principal Arterial
SR 436	Line Dr	S Hunt Club Blvd	Urban Principal Arterial-Other	Principal Arterial
	Hunt Club Blvd	Bear Lake Rd	Urban Principal Arterial-Other	Principal Arterial
	Bear Lake Rd	SR 434	Urban Principal Arterial-Other	Principal Arterial
	SR 434	Lynchfield Ave / Frances Dr	Urban Principal Arterial-Other	Principal Arterial
	Lynchfield Ave / Frances Dr	Wymore Rd / Douglas Ave	Urban Principal Arterial-Other	Principal Arterial
	Wymore Rd/Douglas Ave	I-4	Urban Principal Arterial-Other	Principal Arterial
SR 436 (Altamonte Dr E)	I-4	Northlake Blvd	Urban Principal Arterial-Other	Principal Arterial
	Northlake Blvd	Palm Springs Dr	Urban Principal Arterial-Other	Principal Arterial
	Palm Springs Dr	CR 427 (Maitland Ave)	Urban Principal Arterial-Other	Principal Arterial
	CR 427 (Maitland Ave)	US 17-92	Urban Principal Arterial-Other	Principal Arterial
SR 436	US 17-92	Red Bug Lake Rd	Urban Principal Arterial-Other	Principal Arterial
	Red Bug Lake Rd	Howell Branch Rd	Urban Principal Arterial-Other	Principal Arterial
	Howell Branch Rd	Orange County	Urban Principal Arterial-Other	Principal Arterial

<sup>(1)</sup> Not included in Concurrency/Road Impact Fee Network

**Bold text** shows FDOT roadway classifications that have been updated since the previous comp plan.



## Generalized Maximum Service Volumes for County Arterial and Collector Roadways

#### **Annual Average Daily Volumes**

<b>Urban Arterial and Co</b>	llector Roadways		
LOS	2-Lane	4-Lane	6-Lane
Α	13,640	0	0
В	14,620	19,150	28,730
С	15,530	25,540	38,310
D	17,800	32,320	48,520
E	19,360	42,560	63,840
<b>Rural Arterial and Col</b>	lector Roadways		
LOS	2-Lane	4-Lane	6-Lane
Α	2,250	15,675	23,510
В	5,250	23,750	35,625
С	9,000	30,875	46,310
D	15,000	38,000	57,000
Е	20,000	47,500	71,250

#### **Peak Hour Directional Volumes**

<b>Urban Arterial and Co</b>	ollector Roadways		
LOS	2-Lane	4-Lane	6-Lane
Α	640	0	0
В	680	900	1,340
С	730	1,200	1,800
D	830	1,600	2,450
E	900	2,100	3,000
Rural Arterial and Co	llector Roadways		
LOS	2-Lane	4-Lane	6-Lane
Α	100	780	1,100
В	260	1,180	1,670
С	450	1,530	2,160
D	740	1,900	2,700
E	1,000	2,400	3,300

Source: Seminole County (2008)



#### **Generalized Maximum Service Volumes for State Roadways**

#### **Annual Average Daily Volumes**

Arterials				
LOS	2-Lane	4-Lane	6-Lane	8-Lane
Α	14,385	16,000	25,000	34,000
В	15,750	25,000	35,000	45,000
С	16,380	33,000	45,000	57,000
D	17,325	40,000	52,000	64,000
E	18,270	48,000	60,000	72,000
Freeways				
LOS		4	6	8
А		27,800	41,700	55,500
В		42,800	64,300	85,700
С		61,100	91,600	122,200
D		73,800	110,700	147,600
E		79,300	119,000	158,700

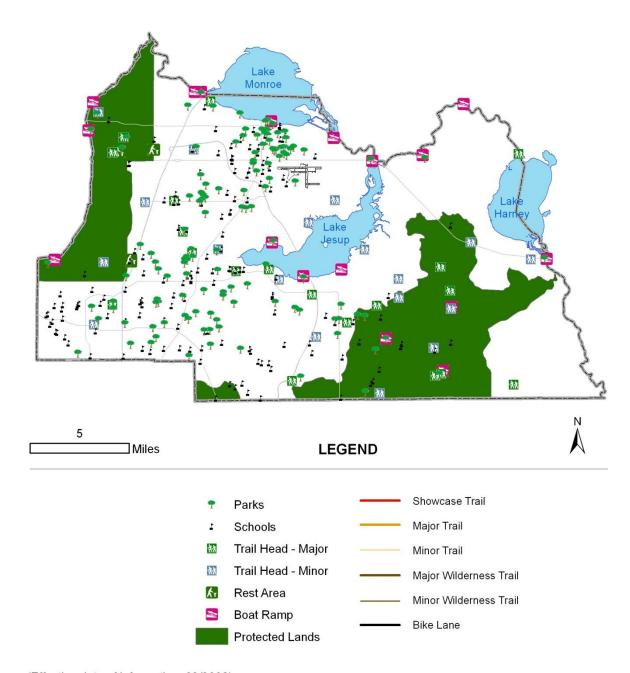
#### **Peak Hour Directional Volumes**

Arterials				
LOS	2-Lane	4-Lane	6-Lane	8-Lane
Α	670	750	1,170	1,590
В	740	1,170	1,640	2,110
С	770	1,540	2,100	2,660
D	810	1,760	2,570	3,330
E	850	2,000	2,800	3,600
Freeways				
LOS		4-Lane	6-Lane	8-Lane
Α		1,270	1,970	2,660
В		2,110	3,260	4,410
С		2,940	4,550	6,150
D		3,580	5,530	7,480
E		3,980	6,150	8,320

Source: Seminole County (2008)



#### **Greenways and Trails Linkages**





#### **Level of Service Standards for State Highways**

Strategic Intermodal System (SIS)	Urbanized Areas	Transitioning Urbanized Areas	Rural Areas	Roadways Parallel to Exclusive Transit Facilities	Special Transportation Aareas	Constrained and Backlogged Roadways
Limited Access Highways* (Freeway)	D (E)	С	В	E (E)	D (E)	Maintain
Controlled Access Highway	D	С	В	E	E	Maintain
Other State Roads						
Principal Arterials	E	E	E	E	**	Maintain
Minor Arterials and Others	E	E	E	E	**	Maintain

<sup>\*</sup> Level of service standards inside parentheses apply to general use lanes only when exclusive through lanes

TRA Exhibit-20 TRANSPORTATION

<sup>\*\*</sup> Level of service standards for Special Transportation Areas to be consistent with policies in this Comprehensive Plan.

#### **Needed Unfunded Transportation Improvements**

Segment	From	То	Improvement	
Interstate 4	SR 434	Volusia County Line	6+ Special Use Lanes	
SR 426	Orange County Line	SR 417	Widen to 6 Lanes	
SR434	SR 436	Montgomery Rd	Widen to 6 Lanes	
SR 436	Interchange w/ Howell Branch Rd		New Interchange	
SR 434	SR 417	Mitchell Hammock Rd	Widen to 4 Lanes	
SR 46	SR 415	CR 426	Widen to 4 Lanes	
SR 414	Bear Lake Rd	Orange/Seminole County Line	Widen to 6 Lanes	

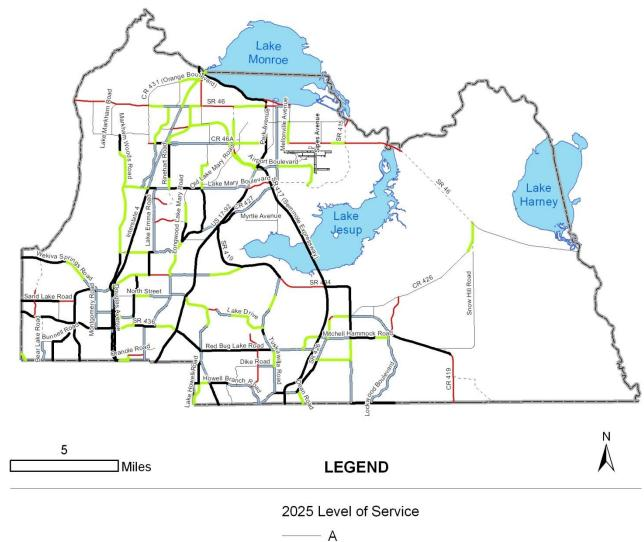
Source: MetroPlan Orlando

TRA Exhibit-21 TRANSPORTATION





#### **Projected Roadway Level Of Service 2025**



----- B

— C

\_ D

<u> —</u> Е



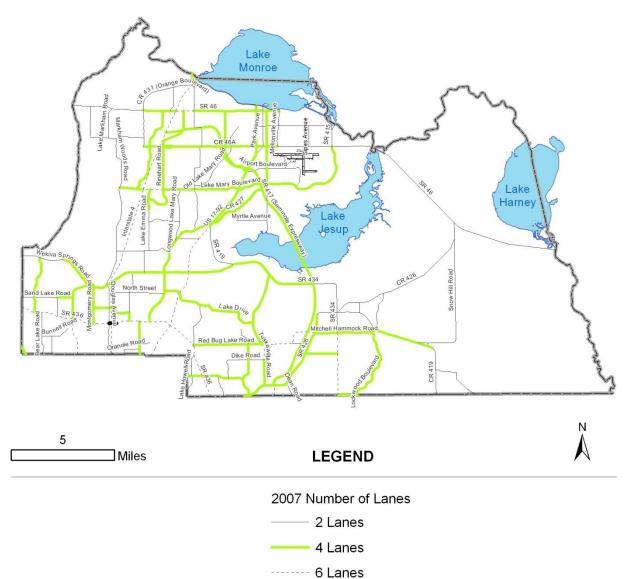
### **Roadway Maintenance Responsibilities**

	Arterial Miles	Collector Miles	Toal Miles	% of Total
State Highway System	153.00	0.00	153.00	43.90%
County Road System	68.94	99.40	168.34	48.30%
City Streets	1.69	25.65	27.34	7.80%
Total	223.63	125.05	348.68	100.00%
% of Total	64.10%	35.90%	100.00%	

Source: Seminole County GIS Department



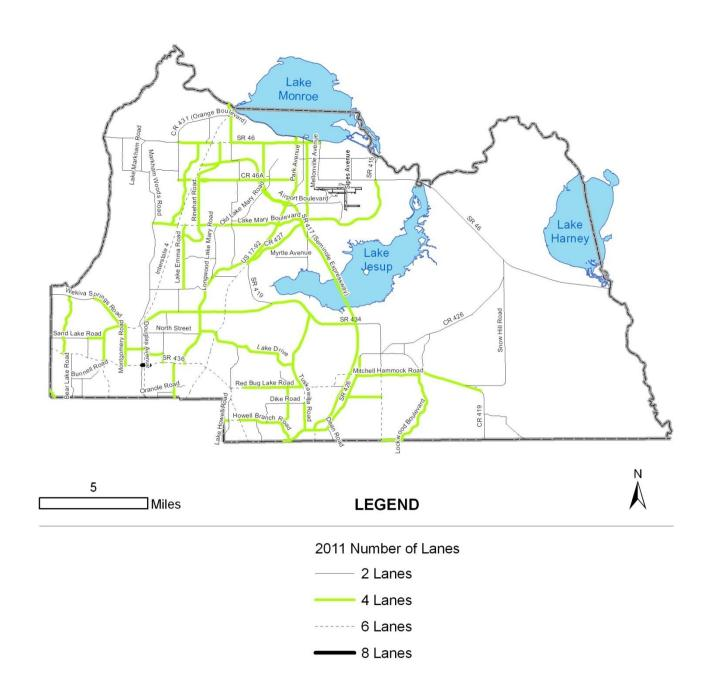
#### **Roadway Number of Lanes 2007**



- 8 Lanes

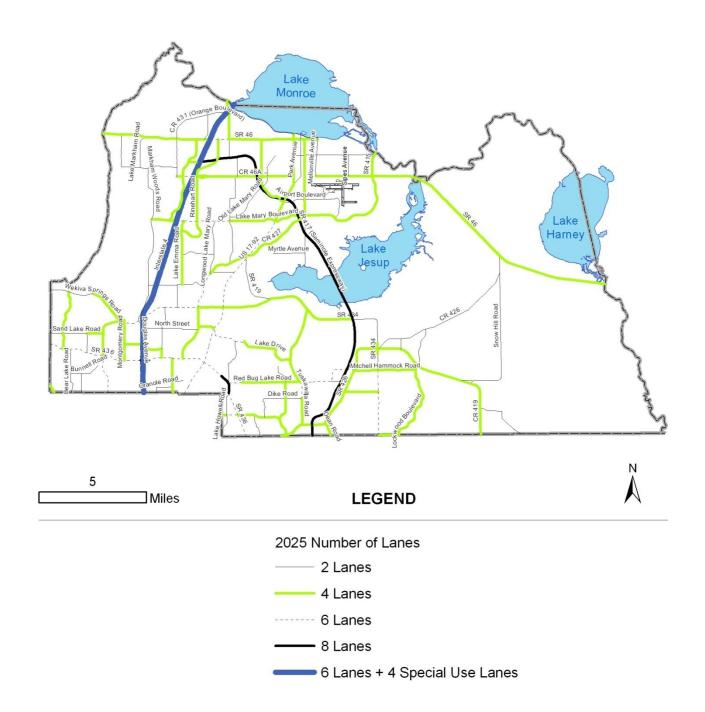


#### **Roadway Number of Lanes 2011**



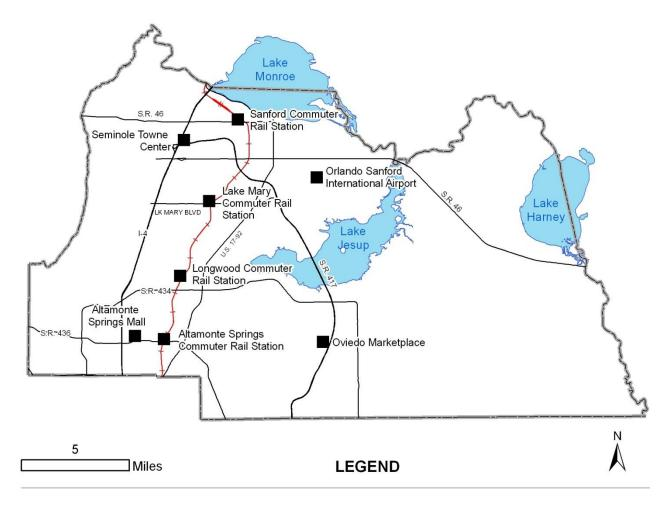


#### **Roadway Number of Lanes 2025**





#### **Significant Parking Facilities**



Significant Parking Facilities Proposed Commuter Rail Line



## **TCEA 11x17**

#### Map Title:

## Seminole County US 17-92 MXD PARCELS WITHIN CRA

#### **GIS.mxd Location:**

L:\pl\projects\DataFolder\GIS\FLU\_MXD\_EAR\_ TAZ\_Map\_Sprg09\_Amended.mxd

#### Former location:

L:\pl\projects\comp plan\EAR 2006\EAR Based
Amendments\Revised\_Exhibits\_CGA\SemCo Complete 08-042008\MapDocuments\Transmittal\
SemCo\_US1792\_TranspConnExcepAreaCorridor\_AdoptedExhibit.mxd

Print from 11x17 mxd as jpg,
then paste jpg into "L:\pl\library\projects\comp
plan\2010\fall\tra\element\exhibit images\TRA US 1792 MXD wi
CRA Exh Ord 2009-36.doc" between H/F,
Print as pdf and insert into 8x11 pdf printing of this document.



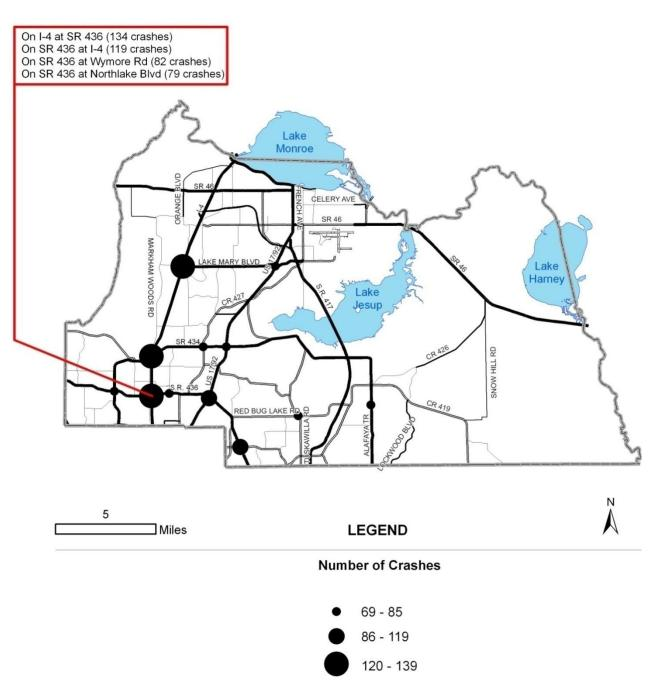
**Top 15 Crash Locations Data for 2006** 

LOCATION	CRASHES	INJURED	FATALITIES
On I-4 @ SR 434	139	21	
On I-4 @ SR 436	134	22	
On I-4 @ Lake Mary Blvd.	124	27	
On SR 436 @ I-4	119	7	
US 17-92 @ SR 436	111	13	
SR 436 @ Howell Branch Rd	99	10	
Red Bug Lake Rd @ Tuskawilla Rd	85	11	
SR 436 @ Wymore Rd	82	3	
SR 434 @ Mitchell Hammock Rd	80	7	
SR 436 @ Northlake Blvd	79	7	1
SR 434 @ CR 427	77	6	
US 17-92 @ SR 434	76	7	
US 17-92 @ Lake Mary Blvd.	74	13	1
SR 436 @ SR 434	72		
SR 436 @ Palm Springs Dr	69	2	

Source: Seminole County Traffic Engineering

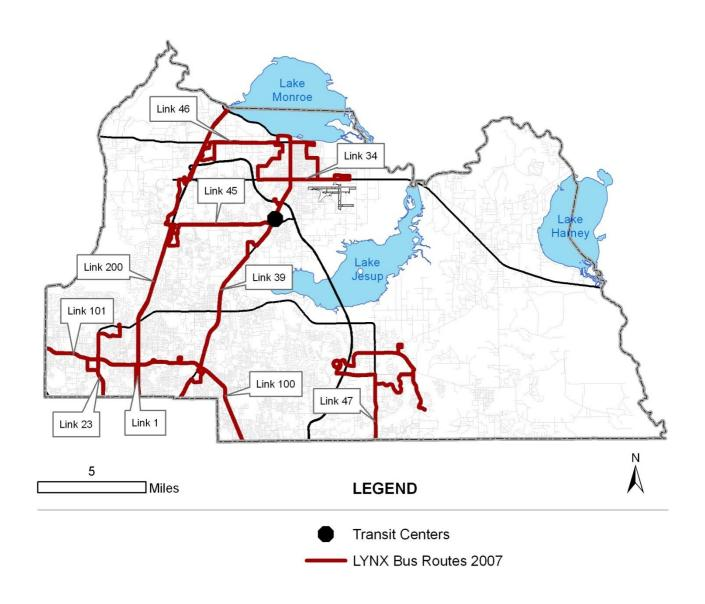


**Top 15 Crash Locations Map for 2006** 



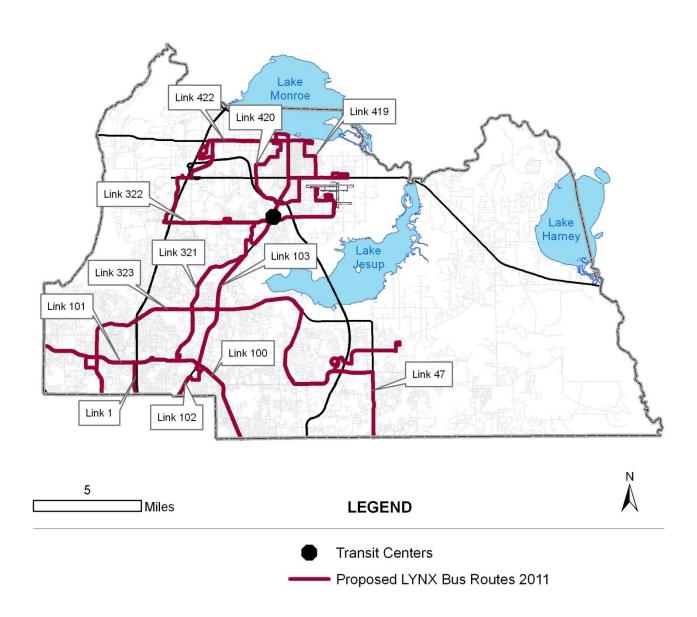


#### **Transit Service 2007**



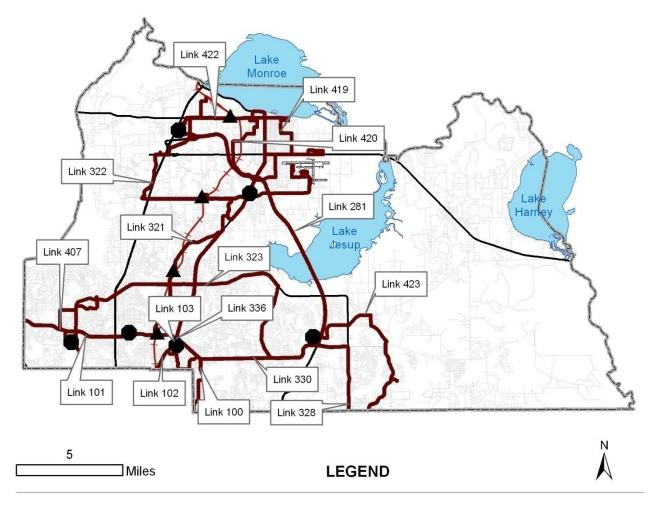


#### **Transit Service 2011**





#### **Transit Service 2025**



Proposed LYNX Routes 2025

Commuter Rail Line

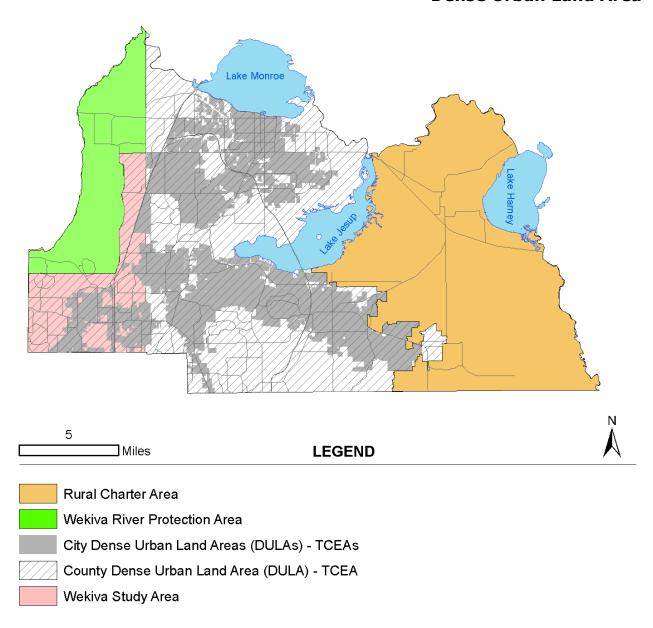
Commuter Rail Stations

**Transit Centers** 

(Source: 2017 LYNX Transit Development Plan)



## **Transportation Concurrency Exception Areas Dense Urban Land Area**



NOTE: That portion of the DULA Area witnin the Wekiva Study Area is NOT exempt from DRI requirements.

TRA - Effective date of information: 06/2009 This exhibit last amended 12/08/2009 by Ord. 2009-36



#### **Travel Time Level of Service Criteria**

### Rural Areas and Areas Less Than 5,000 Population

LOS	Freeways		Two-Lane Highways		Interrupted
		Arterials			Arterials
(measure)	(v/c)	(v/c)	55 mph (v/c)	45 mph (v/c)	(average travel
					speed)
Α	≤ 0.35	≤ 0.30	≤ 0.12	≤ 0.09	≥ 42 mph
В	≤ 0.54	≤ 0.54	≤ 0.24	≤ 0.21	≥ 34 mph
С	≤ 0.77	≤ 0.71	≤ 0.39	≤ 0.36	≥ 27 mph
D	≤ 0.93	≤ 0.87	≤ 0.62	≤ 0.60	≥ 21 mph
E	≤ 1.00	≤ 1.00	≤ 1.00	≤ 1.00	≥ 16 mph
F	> 1.00	> 1.00	> 1.00	> 1.00	< 16 mph

### Urbanized Areas, Transitioning Areas, and Areas over 5,000 Population

LOS	Freeways	Uninterrupted	Two-Lane Arterials			
		Multi-Lane	Class			
			I	II	III	
(measure)	(v/c)	(v/c)	(average travel speed)			
Α	≤ 0.35	N/A	≥ 35 mph	≥ 30 mph	≥ 25 mph	
В	≤ 0.54	≤ 0.45	≥ 28 mph	≥ 24 mph	≥ 19 mph	
С	≤ 0.77	≤ 0.60	≥ 22 mph	≥ 18 mph	≥ 13 mph	
D	≤ 0.93	≤ 0.76	≥ 17 mph	≥ 14 mph	≥ 9 mph	
E	≤ 1.00	≤ 1.00	≥ 13 mph	≥ 10 mph	≥ 7 mph	
F	> 1.00	> 1.00	< 13 mph	< 10 mph	< 7 mph	



#### **2025 Multimodal Transportation**

